

Open Space and Places for People Grant Program

Summary Sheets | Published June 2021 | Version 1.2





Government of South Australia Attorney-General's Department



Open Space and Places for People Grant Program Summary Sheets © Government of South Australia. Published June 2021. All rights reserved.

While every reasonable effort has been made to ensure that this document is correct at the time of publication, the Minister for Planning and Local Government, the State of South Australia, its agencies, instrumentalities, employees and contractors disclaim any and all liability to any person in respect to anything or the consequence of anything done or omitted to be done in reliance upon the whole or any part of this document.

Sidney Million Cha

ayspace, Bonython Park, City

Photo


Contents

Project Summary Sheets

5	Alexandrina Council	
	Upgrade Goolwa Beach Public Spaces	
7	City of Adelaide Events Infrastructure Kadlitpina/Rundle Park and Murlawirrapurka/Rymill Park	
9	City of Adelaide Paxtons Walk Revitalisation	
11	City of Adelaide Reviving Laneways to Adelaide's West End - Stage 1 - Upgrading Soloman, Rosina and Burnett Streets	
13	City of Charles Sturt Military Road and Main Street Upgrade and Public Plaza	
15	City of Holdfast Bay Revitalisation of Former Buffalo Site	
17	City of Marion Hugh Johnson Boulevard Regional Reserve	
19	City of Norwood Payneham & St Peters Dunstan Adventure Playground Redevelopment	
21	City of Norwood Payneham & St Peters River Torrens Linear Park Shared Path Enhancement - Stage 2	
23	City of Onkaparinga Port Willunga North Coast Park Trail	
25	City of Playford Fremont Park Eastern Upgrade - Stage 3	
27	City of Port Adelaide Enfield E.A. Carlson Reserve and Playspace Upgrade	
29	City of Salisbury Green Trails Program - Little Para River, Salisbury Heights	

31 City of Tea Tree Gully Golden Fields Adventure Playspace

33	City of West Torrens Apex Park Stage 2 Redevelopment
35	City of West Torrens Land Purchase for a Shared Path, Thebarton
37	Copper Coast Council Queen Square Activation Project
39	Copper Coast Council Wallaroo to Moonta Walking and Cycling Shared Path
41	District Council of Streaky Bay Streaky Bay Youth Precinct
43	District Council of Yankalilla Normanville Foreshore Project
45	Mid Murray Council Murray Coorong Trail
47	Mount Barker District Council Nairne Village Green - Play and Youth - Stage 2
49	The Barossa Council Tanunda Recreation Inclusive Playground
51	The Flinders Ranges Council Flinders Ranges Streetscaping Implementation
53	The Flinders Ranges Council The Quorn Bush Tucker Walk Stage 2
55	Town of Gawler Princes Park Community Recreation Hub Stage 1
57	Town of Walkerville Hamilton Reserve Rejuvenation



_

Planning and Development Fund


What is it?

The Planning and Development Fund (the Fund) operates under the *Planning, Development and Infrastructure Act 2016* (the Act) and provides the means for open space and public realm investment across South Australia.

Money paid into the Fund is derived from monetary payments in lieu of open space requirements for development involving the division of land into 20 or fewer allotments and also for strata and community titles. The Fund is expended in line with provisions within the Act and is in line with provisions within the Act and administered by the Office for Design and Architecture SA within the Attorney-General's Department.

The Fund allows the South Australian Government to adopt a state-wide approach to strategically implement open space and public realm projects in an objective manner. While supporting the Minister for Planning and Local Government (the Minister) to acquire, manage and develop land for open space, the Fund provides grant funding opportunities for local government through the **Open Spaces and Places for People Grant Program** (the Grant Program).

The following summary sheets present projects funded in the 2020-21 Grant Program, including a total of 27 projects with a combined funding request of \$22.2 million. These projects will be delivered across 21 council areas, focusing on recreational, social and wellbeing outcomes for communities, while strengthening the conservation and enjoyment of our natural environment.



Project Summary Sheets



Upgrade Goolwa Beach Public Spaces

Alexandrina Council

The State Government is committed to investing in open space and public realm across South Australia, by supporting projects lead by local government. The Upgrade Goolwa Beach Public Spaces project received funding in the 2020-21 Open Space and Places for People Grant Program, financed through the Planning and Development Fund.

Cost and Funding Contribution

Contribution Source	Amount (GST exclusive)
Council Contribution ¹	\$1,045,000
Other Contribution ²	\$0
Grant Contribution ³	\$995,000
Total Project Cost	\$2,040,000

1. Council's contribution is the direct investment toward the project, allocated from the council's budget. This can also include in-kind works where a monetary amount equivalent has been provided.

- 2. Other contributions can consist of funding support from community groups, as well as external funding from other State and Commonwealth Government grant programs. Additionally, this can include joint partnerships with other councils to achieve regional priorities.
- 3. Grant contribution is the funding amount provided to council by the Government of South Australia, financed by the Planning and Development Fund.

Project Duration

This project is to commence from July 2021 with anticipated completion in December 2022.* *Grant recipients are provided 18 months to complete the project. The project program and duration may be subject to change.

Project Description

The project seeks to deliver a range of upgraded public spaces, new community infrastructure, amenities and facilities within Goolwa Beach. Key elements of the project include:

- ✓ Creating a beachside promenade between the carpark and the foreshore dunes
- Shading, seating, shelters, showers, elevated viewing deck, natural landscaping and opportunities for smart technology
- Providing a new shared path to connect Goolwa Beach with Encounter Bikeway providing safer pedestrian and cycle access
- ✓ Creating infrastructure for 4WD vehicle's and upgrading of the existing access track
- ✓ Upgrading existing pedestrian access to the beach for shared use and accessibility

Alexandrina Council

Additional Design Information

Concept Plan



Visualisation (Artist Impression)



SLSC vehicle and pedestrian/disability access to beach - widen track, replace erosion fencing, install soft infrastructure

2 SLSC watch tower (existing)

Events Infrastructure Kadlitpina/Rundle Park and Murlawirrapurka/Rymill Park

City of Adelaide

The State Government is committed to investing in open space and public realm across South Australia, by supporting projects lead by local government. The Events Infrastructure Kadlitpina/ Rundle and Murlawirrapurka/Rymill Parks project received funding in the 2020-21 Open Space and Places for People Grant Program, financed through the Planning and Development Fund. This project was supported as a strategic investment.

Cost and Funding Contribution

Contribution Source	Amount (GST exclusive)
Council Contribution ¹	\$1,326,733
Other Contribution ²	\$0
Grant Contribution ³	\$1,108,480
Total Project Cost	\$2,435,213

1. Council's contribution is the direct investment toward the project, allocated from the council's budget. This can also include in-kind works where a monetary amount equivalent has been provided.

2. Other contributions can consist of funding support from community groups, as well as external funding from other State and Commonwealth Government grant programs. Additionally, this can include joint partnerships with other councils to achieve regional priorities.

 Grant contribution is the funding amount provided to council by the Government of South Australia, financed by the Planning and Development Fund.

Project Duration

This project is to commence from July 2021 with anticipated completion in March 2022.* *Grant recipients are provided 18 months to complete the project. The project program and duration may be subject to change.

Project Description

The project seeks to provide improved and upgraded services that will support the ongoing and continued use of Rundle and Rymill Parks as major community event and entertainment hubs in the eastern Park Lands. Key elements of the project include:

- Accessibility to permanent infrastructure to support major community events and public safety
- Supporting Adelaide's local and international events to be more sustainable in operation, reducing economic and environmental impacts
- Providing services infrastructure that contributes to the vibrancy of Adelaide while addressing current and projected demand

City of Adelaide

Additional Design Information

Location Plan



Proposed Infrastructure

 \frown



Paxtons Walk Revitalisation

City of Adelaide

The State Government is committed to investing in open space and public realm across South Australia, by supporting projects lead by local government. The Paxtons Walk Revitalisation project received funding in the 2020-21 Open Space and Places for People Grant Program, financed through the Planning and Development Fund. This project was supported as a strategic investment.

Cost and Funding Contribution

Contribution Source	Amount (GST exclusive)
Council Contribution ¹	\$500,000
Other Contribution ²	\$0
Grant Contribution ³	\$2,200,000
Total Project Cost	\$2,700,000

1. Council's contribution is the direct investment toward the project, allocated from the council's budget. This can also include in-kind works where a monetary amount equivalent has been provided.

- 2. Other contributions can consist of funding support from community groups, as well as external funding from other State and Commonwealth Government grant programs. Additionally, this can include joint partnerships with other councils to achieve regional priorities.
- 3. Grant contribution is the funding amount provided to council by the Government of South Australia, financed by the Planning and Development Fund.

Project Duration

This project is to commence from September 2021 with anticipated completion in July 2022.* *Grant recipients are provided 18 months to complete the project. The project program and duration may be subject to change.

Project Description

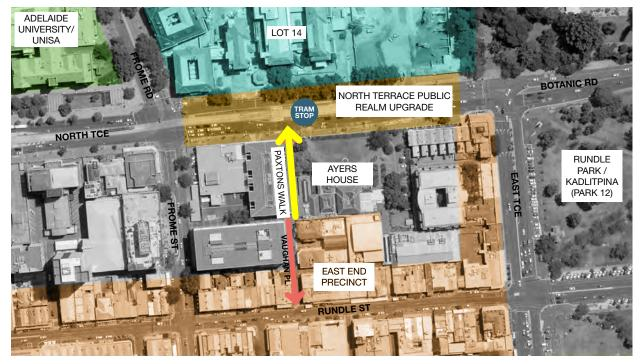
This project seeks to transform a tired and constrained walkway into a vibrant, welcoming, green and accessible place. Key elements of the project include:

- ✓ Providing a key linkage between Adelaide's East End Precinct and Lot Fourteen
- ✓ Creating a welcoming and accessible place, while reflecting the character of the East End
- Addressing projected future increase in pedestrian volume and movement
- Providing tiered public seating and flexible outdoor space to complement dining opportunities for adjacent businesses
- ✓ Opening views to Ayers House gardens by removing the shared boundary fence
- Creating a green and comfortable environment that interfaces between the differing environments of the Ayers House landscape, the Palais apartments, Vaughan Place and North Terrace

City of Adelaide

Additional Design Information

Location Plan



Visualisation (Artist Impression)





Reviving Laneways to Adelaide's West End - Stage 1 Upgrading Soloman, Rosina and Burnett Streets

City of Adelaide

The State Government is committed to investing in open space and public realm across South Australia, by supporting projects lead by local government. The Reviving Laneways to Adelaide's West End - Stage 1 - Upgrading Soloman, Rosina and Burnett Streets project received funding in the 2020-21 Open Space and Places for People Grant Program, financed through the Planning and Development Fund. This project was supported as a strategic investment.

Cost and Funding Contribution

Contribution Source	Amount (GST exclusive)
Council Contribution ¹	\$452,500
Other Contribution ²	\$O
Grant Contribution ³	\$357,500
Total Project Cost	\$810,000

1. Council's contribution is the direct investment toward the project, allocated from the council's budget. This can also include in-kind works where a monetary amount equivalent has been provided.

2. Other contributions can consist of funding support from community groups, as well as external funding from other State and Commonwealth Government grant programs. Additionally, this can include joint partnerships with other councils to achieve regional priorities.

3. Grant contribution is the funding amount provided to council by the Government of South Australia, financed by the Planning and Development Fund.

Project Duration

This project is to commence from July 2021 with anticipated completion in December 2021.* *Grant recipients are provided 18 months to complete the project. The project program and duration may be subject to change.

Project Description

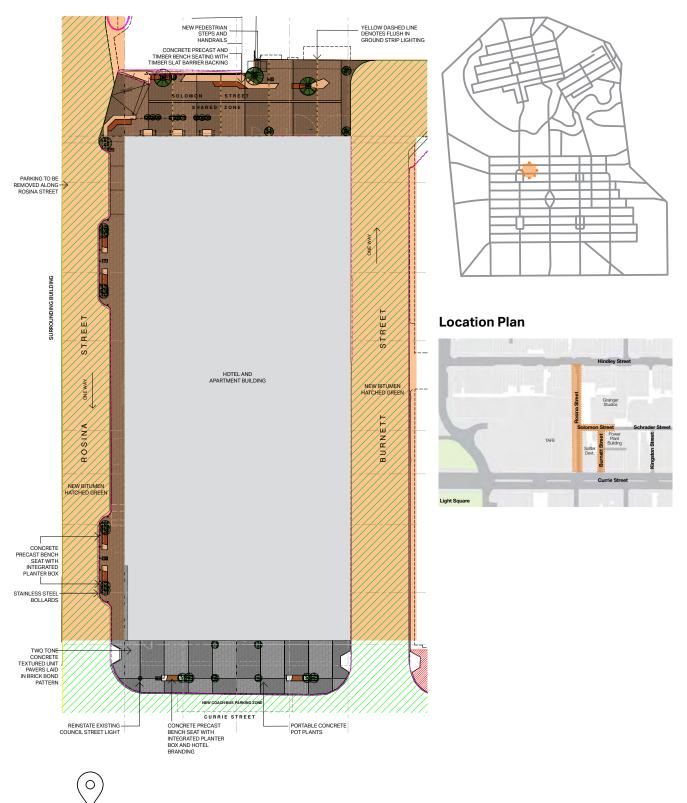
The project seeks to upgrade the interconnected laneways of Solomon, Burnett and Rosina streets, to support the extension of the entertainment precinct and create a pedestrian-friendly public realm. Stage 1 of the project involves the delivery of public realm upgrades on Solomon Street. Key elements of the project include:

- Aligning with significant visitor volume and surrounding investment to the precinct
- Supporting enhanced public realm amenity for new residents and tourists
- Improvements to existing pedestrian accessibility and public safety
- ✓ Use of innovative green infrastructure to cool and improve climate resilience

City of Adelaide

Additional Design Information

Concept Plan



Location Map

Military Road and Main Street Upgrade and Public Plaza

City of Charles Sturt

The State Government is committed to investing in open space and public realm across South Australia, by supporting projects lead by local government. The Military Road and Main Street Upgrade and Public Plaza project received funding in the 2020-21 Open Space and Places for People Grant Program, financed through the Planning and Development Fund.

Cost and Funding Contribution

Contribution Source	Amount (GST exclusive)
Council Contribution ¹	\$9,145,550
Other Contribution ²	\$2,590,651
Grant Contribution ³	\$2,612,638
Total Project Cost	\$14,348,839

1. Council's contribution is the direct investment toward the project, allocated from the council's budget. This can also include in-kind works where a monetary amount equivalent has been provided.

2. Other contributions can consist of funding support from community groups, as well as external funding from other State and Commonwealth Government grant programs. Additionally, this can include joint partnerships with other councils to achieve regional priorities.

 Grant contribution is the funding amount provided to council by the Government of South Australia, financed by the Planning and Development Fund.

Project Duration

This project is to commence from July 2021 with anticipated completion in October 2022.* *Grant recipients are provided 18 months to complete the project. The project program and duration may be subject to change.

Project Description

The project seeks to transform the western end of Main Street (Seaview Road to Military Road) in Henley Beach into a public plaza, as well as revitalise the streetscapes of Military Road (North to South Street) and Main Street (Military Road to East Terrace). Key elements of the project include:

- Creating a public plaza with shaded lawn, sheltered public seating, improved pedestrian access, bicycle rails, feature lighting, outdoor dining areas and public art
- ✓ Landscaping with additional greenery, tree canopy and wider paths
- ✓ Integrating the space with the vibrant Henley Square to create an open space linkage for the local community
- ✓ Reducing urban heat, encouraging active transport, and improving the public realm to promote community participation
- ✓ Improving street amenity and pedestrian safety while providing better access to Henley Square

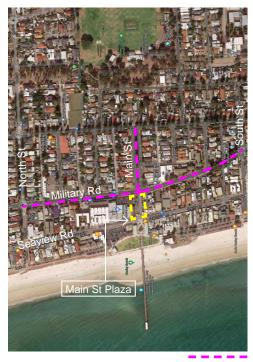
City of Charles Sturt

Additional Design Information

Concept Plan



Location Plan



Visualisation (Artist Impression)





Project Extent Main Street Plaza



Revitalisation of Former Buffalo Site

City of Holdfast Bay

The State Government is committed to investing in open space and public realm across South Australia, by supporting projects lead by local government. The Revitalisation of Former Buffalo Site project received funding in the 2020-21 Open Space and Places for People Grant Program, financed through the Planning and Development Fund.

Cost and Funding Contribution

Contribution Source	Amount (GST exclusive)
Council Contribution ¹	\$175,000
Other Contribution ²	\$0
Grant Contribution ³	\$100,000
Total Project Cost	\$275,000

1. Council's contribution is the direct investment toward the project, allocated from the council's budget. This can also include in-kind works where a monetary amount equivalent has been provided.

- 2. Other contributions can consist of funding support from community groups, as well as external funding from other State and Commonwealth Government grant programs. Additionally, this can include joint partnerships with other councils to achieve regional priorities.
- 3. Grant contribution is the funding amount provided to council by the Government of South Australia, financed by the Planning and Development Fund.

Project Duration

This project is to commence from July 2021 with anticipated completion in July 2022.* *Grant recipients are provided 18 months to complete the project. The project program and duration may be subject to change.

Project Description

The project seeks to develop conceptual and detailed design for the re-purposing of the former HMS buffalo site for future community use, complementing the already completed upgrade of Wigley Reserve. Key elements of the project include:

- Designing a multi-use space for recreation and leisure activities including water access and barbecue facilities, to add vibrancy to the area
- Designing open natural space with landscaping, vegetation, shaded areas and seating
- Prioritising improved accessibility and safety by re-imagining the site no longer accessible to the community
- Designing a high quality community space of regional and Kaurna significance, enhancing recreation and tourism opportunities
- Promoting urban greening by increasing native species through plant selection

City of Holdfast Bay

Additional Design Information

Location Plan



Hugh Johnson Boulevard Regional Reserve

City of Marion

The State Government is committed to investing in open space and public realm across South Australia, by supporting projects lead by local government. The Hugh Johnson Boulevard Regional Reserve project received funding in the 2020-21 Open Space and Places for People Grant Program, financed through the Planning and Development Fund.

Cost and Funding Contribution

Contribution Source	Amount (GST exclusive)
Council Contribution ¹	\$801,184
Other Contribution ²	\$0
Grant Contribution ³	\$801,184
Total Project Cost	\$1,602,368

1. Council's contribution is the direct investment toward the project, allocated from the council's budget. This can also include in-kind works where a monetary amount equivalent has been provided.

2. Other contributions can consist of funding support from community groups, as well as external funding from other State and Commonwealth Government grant programs. Additionally, this can include joint partnerships with other councils to achieve regional priorities.

3. Grant contribution is the funding amount provided to council by the Government of South Australia, financed by the Planning and Development Fund.

Project Duration

This project is to commence from December 2021 with anticipated completion in June 2022.* *Grant recipients are provided 18 months to complete the project. The project program and duration may be subject to change.

Project Description

The project seeks to upgrade a regional level playground and reserve at Hugh Johnson Boulevard Reserve, Sheidow Park. The reserve is over four hectares in area, and aims to become a destination for community activity and recreation. This area provides public open space for both local residents and visitors from within and outside the City of Marion. Key elements of the project include:

- Providing a high-quality green space and improvements to a site identified as significant to the community
- ✓ Considering climate change resilience through increased tree canopy and appropriate landscaping
- ✓ Connecting to the Coast to Vines Rail Trail and the Glenthorne Farm National Park
- ✓ Implementing unstructured recreational opportunities including nature play, basketball court, fitness areas, BMX track and shared use paths to encourage physical activity in the community

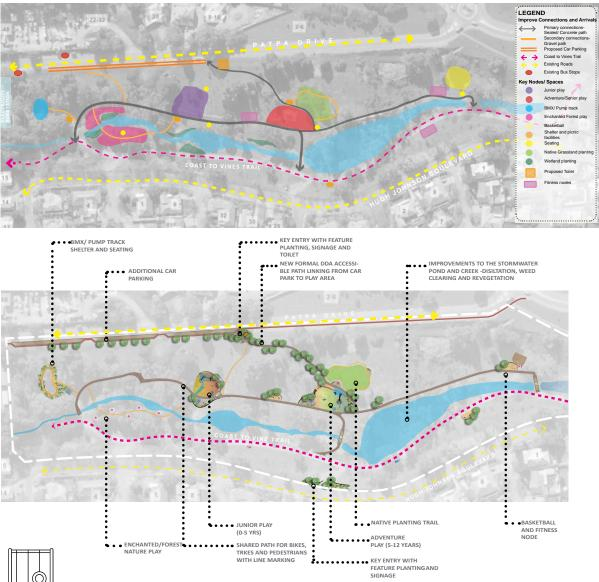
City of Marion

Additional Design Information

Location Plan



Concept Plan



Dunstan Adventure Playground Redevelopment

City of Norwood Payneham & St Peters

The State Government is committed to investing in open space and public realm across South Australia, by supporting projects lead by local government. The Dunstan Adventure Playground Redevelopment project received funding in the 2020-21 Open Space and Places for People Grant Program, financed through the Planning and Development Fund.

Cost and Funding Contribution

Contribution Source	Amount (GST exclusive)
Council Contribution ¹	\$550,000
Other Contribution ²	\$0
Grant Contribution ³	\$450,000
Total Project Cost	\$1,000,000

1. Council's contribution is the direct investment toward the project, allocated from the council's budget. This can also include in-kind works where a monetary amount equivalent has been provided.

- 2. Other contributions can consist of funding support from community groups, as well as external funding from other State and Commonwealth Government grant programs. Additionally, this can include joint partnerships with other councils to achieve regional priorities.
- 3. Grant contribution is the funding amount provided to council by the Government of South Australia, financed by the Planning and Development Fund.

Project Duration

This project is to commence from July 2021 with anticipated completion in January 2023.* *Grant recipients are provided 18 months to complete the project. The project program and duration may be subject to change.

Project Description

The project seeks to design and construct a new playground while maintaining some key elements of the existing Dunstan Adventure Playground. Key elements of the project include:

- Re-designing of the play space through construction of new toilets, playground equipment, fixed shade structures, carpark and split-level embankment
- Creating safe linkages between the playground, shared path and the River Torrens
- Creating a benchmark for innovative and unique playgrounds
- Enticing users to spend longer periods of time at the playground and attract users from outside the City of Norwood Payneham & St Peters council area

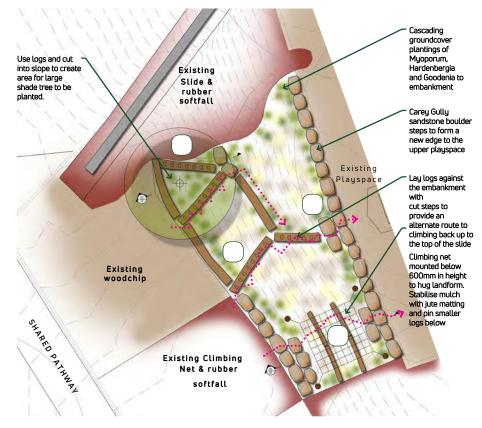
City of Norwood Payneham & St Peters

Additional Design Information

Location Plan



Concept Plan



River Torrens Linear Park Shared Path Enhancement Stage 2

City of Norwood Payneham & St Peters

The State Government is committed to investing in open space and public realm across South Australia, by supporting projects lead by local government. The River Torrens Linear Park Shared Path Enhancement - Stage 2 project received funding in the 2020-21 Open Space and Places for People Grant Program, financed through the Planning and Development Fund.

Cost and Funding Contribution

Contribution Source	Amount (GST exclusive)
Council Contribution ¹	\$1,625,000
Other Contribution ²	\$0
Grant Contribution ³	\$1,350,000
Total Project Cost	\$2,975,000

1. Council's contribution is the direct investment toward the project, allocated from the council's budget. This can also include in-kind works where a monetary amount equivalent has been provided.

2. Other contributions can consist of funding support from community groups, as well as external funding from other State and Commonwealth Government grant programs. Additionally, this can include joint partnerships with other councils to achieve regional priorities.

3. Grant contribution is the funding amount provided to council by the Government of South Australia, financed by the Planning and Development Fund.

Project Duration

This project is to commence from October 2021 with anticipated completion in April 2022.* *Grant recipients are provided 18 months to complete the project. The project program and duration may be subject to change.

Project Description

The project seeks to reconstruct the shared path along the River Torrens Linear Park between the intersection of Battams Road/Ninth Avenue, Royston Park to the east and Twelftree Reserve, College Park to the west, while also encompassing a section of the path that passes through Dunstan Adventure Playground. Key elements of the project include:

- ✓ Increasing pedestrian and cyclist capacity
- Improving safety and accessibility for shared users
- Encouraging recreation such as cycling, walking and running
- ✓ Enhancing a key South Australian open space network

City of Norwood Payneham & St Peters

Additional Design Information

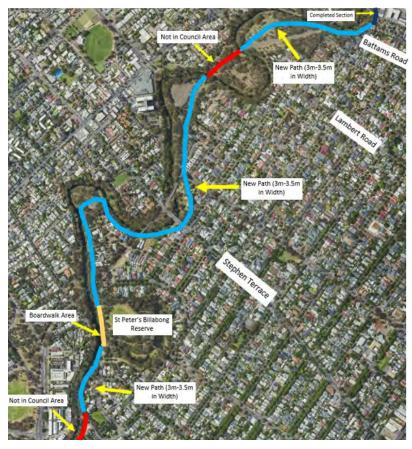
Location Plan





Concept Plan

A



Port Willunga North Coast Park Trail

City of Onkaparinga

The State Government is committed to investing in open space and public realm across South Australia, by supporting projects lead by local government. The Port Willunga North Coast Park Trail project received funding in the 2020-21 Open Space and Places for People Grant Program, financed through the Planning and Development Fund.

Cost and Funding Contribution

Contribution Source	Amount (GST exclusive)
Council Contribution ¹	\$2,100,000
Other Contribution ²	\$0
Grant Contribution ³	\$2,100,000
Total Project Cost	\$4,200,000

1. Council's contribution is the direct investment toward the project, allocated from the council's budget. This can also include in-kind works where a monetary amount equivalent has been provided.

2. Other contributions can consist of funding support from community groups, as well as external funding from other State and Commonwealth Government grant programs. Additionally, this can include joint partnerships with other councils to achieve regional priorities.

3. Grant contribution is the funding amount provided to council by the Government of South Australia, financed by the Planning and Development Fund.

Project Duration

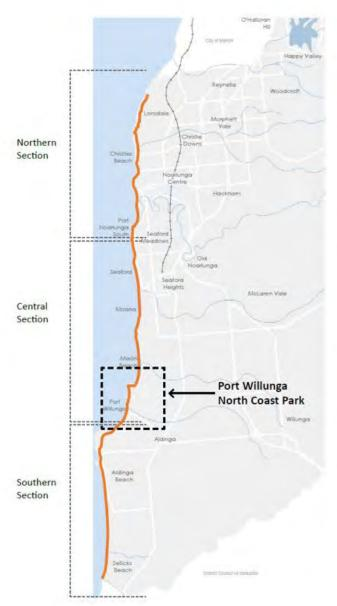
This project is to commence from August 2021 with anticipated completion in January 2023.* *Grant recipients are provided 18 months to complete the project. The project program and duration may be subject to change.

Project Description

The project seeks to deliver a 2.8km trail as part of the Coast Park and formalise an existing well-used informal path to create an attraction for locals and visitors. This part of the trail is in the Port Willunga North segment between the Maslin Unclad Beach car park to Port Willunga foreshore car park. Key elements of the project include:

- Creating an inclusive, safe and convenient accessible pathway to increase visitation by all users
- Showcasing and protecting the cliffs, as well as culturally and environmentally sensitive sites
- Providing an improved trail network with recreational access to the Port Willunga coast
- ✓ Providing clear consistent wayfinding with maps and distance markers at key locations along the path alignment
- ✓ Utilising robust materials, street furniture and artwork to discourage vandalism, reduce maintenance requirements and encourage a sense of community ownership

City of Onkaparinga



Location Plan

Concept Plan



Fremont Park Eastern Upgrade Stage 3

City of Playford

The State Government is committed to investing in open space and public realm across South Australia, by supporting projects lead by local government. The Fremont Park Eastern Upgrade - Stage 3 project received funding in the 2020-21 Open Space and Places for People Grant Program, financed through the Planning and Development Fund.

Cost and Funding Contribution

Contribution Source	Amount (GST exclusive)
Council Contribution ¹	\$2,300,132
Other Contribution ²	\$0
Grant Contribution ³	\$2,104,921
Total Project Cost	\$4,405,053

1. Council's contribution is the direct investment toward the project, allocated from the council's budget. This can also include in-kind works where a monetary amount equivalent has been provided.

- 2. Other contributions can consist of funding support from community groups, as well as external funding from other State and Commonwealth Government grant programs. Additionally, this can include joint partnerships with other councils to achieve regional priorities.
- Grant contribution is the funding amount provided to council by the Government of South Australia, financed by the Planning and Development Fund.

Project Duration

This project is to commence from July 2021 with anticipated completion in March 2022.* *Grant recipients are provided 18 months to complete the project. The project program and duration may be subject to change.

Project Description

The project seeks to upgrade and activate an underutilised area of Fremont Park. The upgrade will follow on from earlier upgrades of the park (Stages 1 and 2). Key elements of Stage 3 include:

- Creating native gardens, tree planting and expanded irrigated lawn area with new pathways, seating, shelters, drinking fountains and bins
- Creating a dog park with separate small and large sections
- ✓ Coordinating wayfinding and interpretive signage throughout the whole park
- Improving the sense of safety and accessibility to support use
- Improving high quality open space and increasing the range of recreational activities to promote active and healthy lifestyles
- ✓ Increasing urban greening and cooling for a sustainable environment

City of Playford

Additional Design Information

Location Plan



Concept Plan



01 Entry arbour

- 02 Shared use path circuit
- 03
 Creek upgrade

 04
 Main event space and recr
- Main event space and recreation lawns
 Existing mounds reshaped with integrated grassed terraces
- Arbour with integrated picnic settings, bbos
- 07 All abilities play space
- All abilities play sPicnic Shelter
- Entry plaza with feature trees, deck seating pods, wayfinding signage and relocated Paul Trappe stone sculpture
 Proposed carpark with new tree planting
 New shared use bridge crossing
 New ornamental lake incorporating Mains and ASR Water

09 Full size basketball court

10 Arbour with integrated play elements

- Mains and ASR Water Water play (Mains water), nature play and sensory pardens
- Secondary event space
 Existing major tree avenue
 Recreation lawns
 Relocated/ upgraded gazebo
 Native display gardens
 Off leash dog park with zones for small and large dogs

16 Central timber deck

- 23 New maintenance depot and toilet block
- Natural vegetated basin created in existing depression
 Proposed raingarden
 Fitness pod
 New carpark
 Existing toilet block.
 Future bike path connection

24 New vegetated swale

- Proposed road crossing over Main North Road
- LEGEND Existing trees to be retained

 \bigcirc

Proposed new trees 3 metre shared use path (vehicle grade bitumen) Pedestrian path

26

E.A. Carlson Reserve and Playspace Upgrade

City of Port Adelaide Enfield

The State Government is committed to investing in open space and public realm across South Australia, by supporting projects lead by local government. The E.A. Carlson Reserve and Playspace Upgrade project received funding in the 2020-21 Open Space and Places for People Grant Program, financed through the Planning and Development Fund.

Cost and Funding Contribution

Contribution Source	Amount (GST exclusive)
Council Contribution ¹	\$225,000
Other Contribution ²	\$0
Grant Contribution ³	\$225,000
Total Project Cost	\$450,000

1. Council's contribution is the direct investment toward the project, allocated from the council's budget. This can also include in-kind works where a monetary amount equivalent has been provided.

2. Other contributions can consist of funding support from community groups, as well as external funding from other State and Commonwealth Government grant programs. Additionally, this can include joint partnerships with other councils to achieve regional priorities.

3. Grant contribution is the funding amount provided to council by the Government of South Australia, financed by the Planning and Development Fund.

Project Duration

This project is to commence from July 2021 with anticipated completion in March 2022.* *Grant recipients are provided 18 months to complete the project. The project program and duration may be subject to change.

Project Description

The project seeks to construct reserve facilities at E.A. Carlson Reserve, North Haven. Key elements of the project include:

- Implementing a playspace, looped path, turfed kick about area, picnic facilities and new trees
- ✓ Understorey landscaping connected to the existing and new adjacent street network
- ✓ Transforming an unused landscape into an attractive inviting recreational facility
- Providing the existing and fast growing residential community with access to contemporary recreational facilities

City of Port Adelaide Enfield

Additional Design Information

Location Plan



Concept Plan



Note: Concept design and imagery are for illustrative purposes only.

Green Trails Program -Little Para River, Salisbury Heights

City of Salisbury

The State Government is committed to investing in open space and public realm across South Australia, by supporting projects lead by local government. The Green Trails Program - Little Para River, Salisbury Heights project received funding in the 2020-21 Open Space and Places for People Grant Program, financed through the Planning and Development Fund.

Cost and Funding Contribution

Contribution Source	Amount (GST exclusive)
Council Contribution ¹	\$500,000
Other Contribution ²	\$O
Grant Contribution ³	\$500,000
Total Project Cost	\$1,000,000

1. Council's contribution is the direct investment toward the project, allocated from the council's budget. This can also include in-kind works where a monetary amount equivalent has been provided.

2. Other contributions can consist of funding support from community groups, as well as external funding from other State and Commonwealth Government grant programs. Additionally, this can include joint partnerships with other councils to achieve regional priorities.

3. Grant contribution is the funding amount provided to council by the Government of South Australia, financed by the Planning and Development Fund.

Project Duration

This project is to commence from July 2021 with anticipated completion in January 2023.* *Grant recipients are provided 18 months to complete the project. The project program and duration may be subject to change.

Project Description

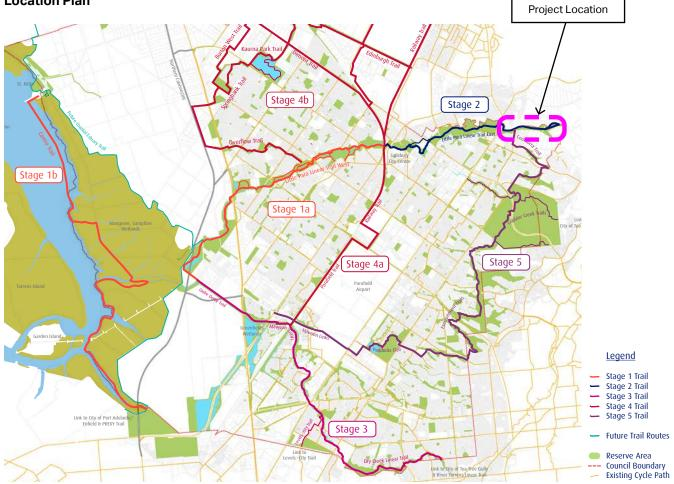
The project seeks to continue the multi-staged council-wide trails program that involves upgrading the existing trail network along the Little Para River and Dry Creek as well as new trails. The project is along the Little Para River (upper) located east of Main North Road. Key elements of the project include:

- ✓ Providing opportunity for recreation and commuter use of the linear open space corridors
- Improving safety and accessibility between Salisbury Heights and Salisbury Park to the Salisbury City Centre
- ✓ Implementing new furniture and lighting for improved safety
- ✓ Introducing wayfinding signage at strategic points

City of Salisbury

Additional Design Information

Location Plan



Concept Plan

 $\langle A \rangle$



Golden Fields Adventure Playspace

City of Tea Tree Gully

The State Government is committed to investing in open space and public realm across South Australia, by supporting projects lead by local government. The Golden Fields Adventure Playspace project received funding in the 2020-21 Open Space and Places for People Grant Program, financed through the Planning and Development Fund.

Cost and Funding Contribution

Contribution Source	Amount (GST exclusive)
Council Contribution ¹	\$750,000
Other Contribution ²	\$0
Grant Contribution ³	\$750,000
Total Project Cost	\$1,500,000

1. Council's contribution is the direct investment toward the project, allocated from the council's budget. This can also include in-kind works where a monetary amount equivalent has been provided.

- 2. Other contributions can consist of funding support from community groups, as well as external funding from other State and Commonwealth Government grant programs. Additionally, this can include joint partnerships with other councils to achieve regional priorities.
- 3. Grant contribution is the funding amount provided to council by the Government of South Australia, financed by the Planning and Development Fund.

Project Duration

This project is to commence from July 2021 with anticipated completion in October 2022.* *Grant recipients are provided 18 months to complete the project. The project program and duration may be subject to change.

Project Description

The project seeks to deliver an adventure playspace, which will provide a unique play experience that focuses on the mental and physical wellbeing of younger members of the community. Key elements of the project include:

- Improving access to the reserve for all ages and abilities, providing accessible connections that are currently limited
- Implementing initiatives that aid climate change adaptation including reducing urban heat, increasing canopy coverage, increasing biodiversity and addressing stormwater management and treatment
- Enhancing the biodiversity of the area and incorporating extensive landscaping within the playspace
- Increasing opportunities for unstructured recreation and community activities, as well as opportunities for social interaction

City of Tea Tree Gully

Additional Design Information

Location Plan



Apex Park Stage 2 Redevelopment

City of West Torrens

The State Government is committed to investing in open space and public realm across South Australia, by supporting projects lead by local government. The Apex Park Stage 2 Redevelopment project received funding in the 2020-21 Open Space and Places for People Grant Program, financed through the Planning and Development Fund.

Cost and Funding Contribution

Contribution Source	Amount (GST exclusive)
Council Contribution ¹	\$1,014,375
Other Contribution ²	\$0
Grant Contribution ³	\$1,000,000
Total Project Cost	\$2,014,375

1. Council's contribution is the direct investment toward the project, allocated from the council's budget. This can also include in-kind works where a monetary amount equivalent has been provided.

2. Other contributions can consist of funding support from community groups, as well as external funding from other State and Commonwealth Government grant programs. Additionally, this can include joint partnerships with other councils to achieve regional priorities.

3. Grant contribution is the funding amount provided to council by the Government of South Australia, financed by the Planning and Development Fund.

Project Duration

This project is to commence from July 2021 with anticipated completion in January 2023.* *Grant recipients are provided 18 months to complete the project. The project program and duration may be subject to change.

Project Description

The project seeks to improve and build on the functionality, accessibility and safety improvements identified in the Apex Park Masterplan and Stage 1 Redevelopment completed in 2019. The works will benefit the wider community and strengthen the link with the River Torrens Linear Park. Key elements of the project include:

- Maximising links with the River Torrens Linear Park and the planned upgrade of Breakout Creek Stage 3, supporting a continuous network for pedestrian and cyclists surrounded by a well-designed landscape
- Providing a diverse range of activities by introducing nature play elements and a bmx track
- Addressing safety concerns by improving visibility and passive surveillance
- Removing dense weed species to support long term sustainability of the reserve

City of West Torrens

Additional Design Information

Location Plan



Concept Plan



Land Purchase for a Shared Path, Thebarton

City of West Torrens

The State Government is committed to investing in open space and public realm across South Australia, by supporting projects lead by local government. The Land Purchase for a Shared Path in Thebarton has received funding in the 2020-21 Open Space and Places for People Grant Program, financed through the Planning and Development Fund.

Cost and Funding Contribution

Contribution Source	Amount (GST exclusive)
Council Contribution ¹	\$290,000
Other Contribution ²	\$0
Grant Contribution ³	\$290,000
Total Project Cost	\$580,000

1. Council's contribution is the direct investment toward the project, allocated from the council's budget. This can also include in-kind works where a monetary amount equivalent has been provided.

2. Other contributions can consist of funding support from community groups, as well as external funding from other State and Commonwealth Government grant programs. Additionally, this can include joint partnerships with other councils to achieve regional priorities.

3. Grant contribution is the funding amount provided to council by the Government of South Australia, financed by the Planning and Development Fund.

Project Duration

This project is to commence from July 2021 with anticipated completion in January 2022.* *Grant recipients are provided 18 months to complete the project. The project program and duration may be subject to change.

Project Description

The project includes the land purchase for a corridor adjacent the southern side of the River Torrens in Thebarton to create a shared-use path. The Thebarton precinct is experiencing significant urban revitalisation, including redevelopment of the former University of Adelaide in this area. The land is located within the former Adelaide University site at Thebarton commencing from Holland Street extending approximately 300m west to Queen Street, approximately 739.6m² in area. Key elements of the land purchase include:

- Supporting upcoming urban infill and population growth
- ✓ Improving the open space network from the city to Thebarton and surrounding suburbs
- Supporting a healthy and active community, tourism and economic activity, urban greening
- ✓ Building resilience to climate change and promoting urban greening

City of West Torrens

Additional Design Information

Location Plan







Queen Square Activation Project

Copper Coast Council

The State Government is committed to investing in open space and public realm across South Australia, by supporting projects lead by local government. The Queen Square Activation project received funding in the 2020-21 Open Space and Places for People Grant Program, financed through the Planning and Development Fund.

Cost and Funding Contribution

Contribution Source	Amount (GST exclusive)
Council Contribution ¹	\$139,475
Other Contribution ²	\$0
Grant Contribution ³	\$91,300
Total Project Cost	\$230,775

1. Council's contribution is the direct investment toward the project, allocated from the council's budget. This can also include in-kind works where a monetary amount equivalent has been provided.

- 2. Other contributions can consist of funding support from community groups, as well as external funding from other State and Commonwealth Government grant programs. Additionally, this can include joint partnerships with other councils to achieve regional priorities.
- 3. Grant contribution is the funding amount provided to council by the Government of South Australia, financed by the Planning and Development Fund.

Project Duration

This project is to commence from July 2021 with anticipated completion in January 2022.* *Grant recipients are provided 18 months to complete the project. The project program and duration may be subject to change.

Project Description

The project seeks to activate an important public place in the heart of Moonta to significantly improve the quality of the green space available to residents and visitors. Key elements of the project include:

- Revitalising existing established assets, such as shade and lawned areas, public art and heritage elements
- ✓ Introducing accessible paths and handrails, and a new accessible public toilet facility
- Adding additional shade trees and structures, event spaces for community events, picnic and barbecue facilities, a family friendly play space, reflection garden and wandering path for quiet recreation
- Addressing community needs by improving accessibility and inclusivity through universal design
- ✓ Enhancing Queen Square as a social hub that supports the recreational and cultural life of Moonta

Copper Coast Council

Additional Design Information

Concept Plan



Visualisation (Artist Impression)

(n) Existing rotunda with plaza

- (92) Existing bus stop retained
- (03) Relocated fountain
- (04) Existing steps retained, new handrails
- (05) Piano bench relocated
- (06) Ryan's Wombat Burrow relocated
- Sealed pathway
- Upgraded toilet block
- Drinking fountain/water point
- (10) Shelter with seating
- (1) Tourism information board(12) Pine avenue
- Reflection garden with wandering path
- Entry plaza with feature paving and seating
- -(15) Themed sculpture play - future works
- (16) Event stage
- Treature planting
- Multifunctional open lawn
- (19) Community feature paving
- (20) Sir Richard Williams Statue
- -Performance seating area
- . Pioneer Cornish Miners, Cecil Thomas Matthew Memorials - relocated
- Indicative market stall arrangement
- Electrical connection point for markets
- Heritage lighting to pathways

 \bigcirc



Wallaroo to Moonta Walking and Cycling Shared Path

Copper Coast Council

The State Government is committed to investing in open space and public realm across South Australia, by supporting projects lead by local government. The Wallaroo to Moonta Walking and Cycling Shared Path project received funding in the 2020-21 Open Space and Places for People Grant Program, financed through the Planning and Development Fund.

Cost and Funding Contribution

Contribution Source	Amount (GST exclusive)
Council Contribution ¹	\$607,000
Other Contribution ²	\$0
Grant Contribution ³	\$418,000
Total Project Cost	\$1,025,000

1. Council's contribution is the direct investment toward the project, allocated from the council's budget. This can also include in-kind works where a monetary amount equivalent has been provided.

2. Other contributions can consist of funding support from community groups, as well as external funding from other State and Commonwealth Government grant programs. Additionally, this can include joint partnerships with other councils to achieve regional priorities.

3. Grant contribution is the funding amount provided to council by the Government of South Australia, financed by the Planning and Development Fund.

Project Duration

This project is to commence from July 2021 with anticipated completion in September 2022.* *Grant recipients are provided 18 months to complete the project. The project program and duration may be subject to change.

Project Description

The project seeks to deliver on the community's identified need for improved passive and active recreational infrastructure. The project involves the construction of a continuous off-road 7.5km shared path between Wallaroo and Moonta to connect the coastal towns. The outdoor and adventure facilities seek to increase the community's accessibility to unstructured open space and increase user safety in both towns. Key elements of the project include:

- ✓ Meeting the increasing community need for a connected shared recreational path
- ✓ Improving the quality and safety of the pedestrian environment in the region
- Providing the community with access to outdoor adventure facilities, to support physical health and wellbeing
- Increasing access to open space for recreation and enjoyment
- ✓ Creating a new tourism asset for the region

Copper Coast Council

Additional Design Information

Location Plan



Legend Proposed Route Listing Railway Track



Streaky Bay Youth Precinct

District Council of Streaky Bay

The State Government is committed to investing in open space and public realm across South Australia, by supporting projects lead by local government. The Streaky Bay Youth Precinct project received funding in the 2020-21 Open Space and Places for People Grant Program, financed through the Planning and Development Fund.

Cost and Funding Contribution

Contribution Source	Amount (GST exclusive)
Council Contribution ¹	\$352,779
Other Contribution ²	\$65,177
Grant Contribution ³	\$352,791
Total Project Cost	\$770,747

1. Council's contribution is the direct investment toward the project, allocated from the council's budget. This can also include in-kind works where a monetary amount equivalent has been provided.

2. Other contributions can consist of funding support from community groups, as well as external funding from other State and Commonwealth Government grant programs. Additionally, this can include joint partnerships with other councils to achieve regional priorities.

3. Grant contribution is the funding amount provided to council by the Government of South Australia, financed by the Planning and Development Fund.

Project Duration

This project is to commence from July 2021 with anticipated completion in January 2023.* *Grant recipients are provided 18 months to complete the project. The project program and duration may be subject to change.

Project Description

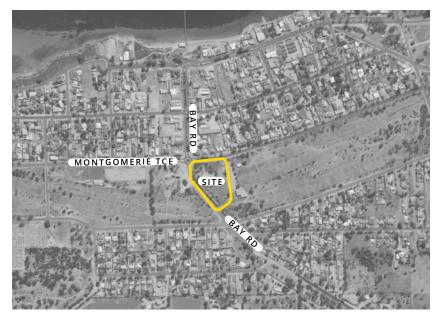
The project seeks to activate and enhance an existing underdeveloped recreational space to promote active and passive opportunities for the community and visitors. The project includes skate bowl upgrades, shelters, picnic settings and barbecue facilities, pump track, recreational paths, nature playground and associated landscaping. Key elements of the project include:

- Supporting social interaction of younger people in the community
- ✓ Improving and enhancing conservation of the site through tree planting, green spaces and stormwater management
- Supporting active recreation, improved mental health and wellbeing
- ✓ Providing inclusive contemporary equipment and introducing new leisure opportunities

District Council of Streaky Bay

Additional Design Information

Location Plan



Concept Plan



Normanville Foreshore Project

District Council of Yankalilla

The State Government is committed to investing in open space and public realm across South Australia, by supporting projects lead by local government. The Normanville Foreshore project received funding in the 2020-21 Open Space and Places for People Grant Program, financed through the Planning and Development Fund.

Cost and Funding Contribution

Contribution Source	Amount (GST exclusive)
Council Contribution ¹	\$2,755,000
Other Contribution ²	\$2,655,050
Grant Contribution ³	\$2,100,000
Total Project Cost	\$7,510,050

1. Council's contribution is the direct investment toward the project, allocated from the council's budget. This can also include in-kind works where a monetary amount equivalent has been provided.

2. Other contributions can consist of funding support from community groups, as well as external funding from other State and Commonwealth Government grant programs. Additionally, this can include joint partnerships with other councils to achieve regional priorities.

 Grant contribution is the funding amount provided to council by the Government of South Australia, financed by the Planning and Development Fund.

Project Duration

This project is to commence from July 2021 with anticipated completion in January 2023.* *Grant recipients are provided 18 months to complete the project. The project program and duration may be subject to change.

Project Description

The project seeks to deliver key elements of the Normanville Foreshore and Jetty Caravan Park Draft Masterplan including creation of a new public plaza and nature play area, additional green space, vibrant beach interface and jetty pedestrian mobility access. The project will include the enhancement of community facilities to integrate with the public realm and new plaza. Key elements of the project include:

- Improving the quality and amenity of the foreshore
- Encouraging visitation and unstructured recreation
- Improving the resilience of infrastructure and natural dune systems against coastal erosion and storm events
- ✓ Supporting economic stimulus for communities, businesses and visitors of the precinct

District Council of Yankalilla

Additional Design Information

Location Plan



Visualisation (Artist Impression)



Murray Coorong Trail

Mid Murray Council

The State Government is committed to investing in open space and public realm across South Australia, by supporting projects lead by local government. The Murray Coorong Trail project received funding in the 2020-21 Open Space and Places for People Grant Program, financed through the Planning and Development Fund.

Cost and Funding Contribution

Contribution Source	Amount (GST exclusive)
Council Contribution ¹	\$227,500
Other Contribution ²	\$0
Grant Contribution ³	\$205,000
Total Project Cost	\$432,500

1. Council's contribution is the direct investment toward the project, allocated from the council's budget. This can also include in-kind works where a monetary amount equivalent has been provided.

2. Other contributions can consist of funding support from community groups, as well as external funding from other State and Commonwealth Government grant programs. Additionally, this can include joint partnerships with other councils to achieve regional priorities.

3. Grant contribution is the funding amount provided to council by the Government of South Australia, financed by the Planning and Development Fund.

Project Duration

This project is to commence from July 2021 with anticipated completion in January 2023.* *Grant recipients are provided 18 months to complete the project. The project program and duration may be subject to change.

Project Description


The project seeks to develop a detailed design proposal for the Murray Coorong Trail. The proposed 450km multi-use trail will stretch along the Murray River, Lakes and Coorong waterways from Cadell in the Riverland to Salt Creek in the Coorong National Park. Key elements of the project include:

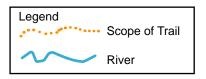
- Designing an extended corridor for outdoor recreation to enhance the enjoyment of public open space
- Designing to include opportunities for the community to engage with nature and participate in recreational social activities
- Prioritising the connection of the trail with existing multi-use, water-based and driving trails
- ✓ Prioritising the implementation of urban greening and climate change resilience, such as planting shade tress and native greenery whilst supporting biodiversity along the trail

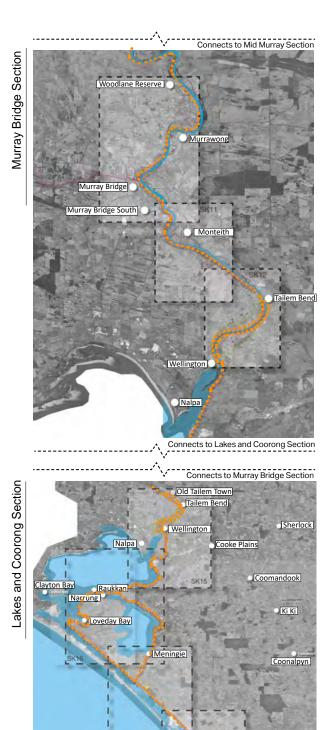
Mid Murray Council

Additional Design Information

Location Plans







Salt Creek

Mid Murray Section

Nairne Village Green - Play and Youth Stage 2

Mount Barker District Council

The State Government is committed to investing in open space and public realm across South Australia, by supporting projects lead by local government. The Nairne Village Green - Play and Youth - Stage 2 project received funding in the 2020-21 Open Space and Places for People Grant Program, financed through the Planning and Development Fund.

Cost and Funding Contribution

Contribution Source	Amount (GST exclusive)
Council Contribution ¹	\$316,000
Other Contribution ²	\$O
Grant Contribution ³	\$316,000
Total Project Cost	\$632,000

1. Council's contribution is the direct investment toward the project, allocated from the council's budget. This can also include in-kind works where a monetary amount equivalent has been provided.

- 2. Other contributions can consist of funding support from community groups, as well as external funding from other State and Commonwealth Government grant programs. Additionally, this can include joint partnerships with other councils to achieve regional priorities.
- 3. Grant contribution is the funding amount provided to council by the Government of South Australia, financed by the Planning and Development Fund.

Project Duration

This project is to commence from July 2021 with anticipated completion in July 2022.* *Grant recipients are provided 18 months to complete the project. The project program and duration may be subject to change.

Project Description

The project seeks to transform an underutilised, prominent public space in the centre of Nairne. Key elements of the project include:

- ✓ Implementing new play spaces, play equipment and a skate-able environment
- Resolving safety issues and interfaces with the interstate rail corridor which passes nearby the site
- ✓ Introducing new accessible public toilets and improved pedestrian access through the site
- Providing a multi-use space for all users and ages while facilitating increased attendance at public events
- Promoting urban greening, climate change resilience and improve sustainability

Mount Barker District Council

Additional Design Information

Location Plan



Concept Plan



Key

- ① Mainstreet garden and sculpture park
- 2 Central access path
- 3 Mural wall (update and relocate existing murals)
- ④ Flying fox (20m)
- $(\mathbf{5})$ Timber rope scramble and nest swing
- 6 Central seating area with bike racks
- ⑦ Skate and scooter park
- $\textcircled{\textbf{8}}$ Nature play and mounding
- (9) Look out (train viewpoint)
- (10) Shelter and bench
- (1) Covered access way
- 12 New toilet (1 disabled and 4 cubicles)
- $\textcircled{\textbf{3}}$ Accessible car park
- 14 Priority parking for CFS (4) rumble strip to entry
- (15) Reserve land outside cadastral boundary
- New compliant pram ramp and crossing point
 Car park with gravel surface (tree sensitive construction)
- (18) New post, rail and wire fencing (alternative location for murals)
- (19) New compliant pedestrian rail crossing
- $\textcircled{\mbox{20}}$ New post and wire fencing to edge of playspace



Tanunda Recreation Inclusive Playground

The Barossa Council

The State Government is committed to investing in open space and public realm across South Australia, by supporting projects lead by local government. The Tanunda Recreation Inclusive Playground project received funding in the 2020-21 Open Space and Places for People Grant Program, financed through the Planning and Development Fund.

Cost and Funding Contribution

Contribution Source	Amount (GST exclusive)
Council Contribution ¹	\$482,763
Other Contribution ²	\$0
Grant Contribution ³	\$330,221
Total Project Cost	\$812,984

1. Council's contribution is the direct investment toward the project, allocated from the council's budget. This can also include in-kind works where a monetary amount equivalent has been provided.

- 2. Other contributions can consist of funding support from community groups, as well as external funding from other State and Commonwealth Government grant programs. Additionally, this can include joint partnerships with other councils to achieve regional priorities.
- 3. Grant contribution is the funding amount provided to council by the Government of South Australia, financed by the Planning and Development Fund.

Project Duration

This project is to commence from July 2021 with anticipated completion in November 2022.* *Grant recipients are provided 18 months to complete the project. The project program and duration may be subject to change.

Project Description

The project seeks to deliver an inclusive, inter-generational regional playspace at Tanunda Recreation Park, which is the primary public sport, recreation and community precinct in Tanunda. Key elements of the project include:

- Adventure play to support the development of motor skills and creativity, including the provision for sand and water elements
- ✓ Youth activities such as outdoor games
- ✓ High quality amenities including a barbecue, drink foundation, seating area and all accessible toilet
- ✓ Retaining natural shade and existing plant species, with complementary new tree plantings, landscaping and pedestrian connections through the playspace
- Preserving of the existing heritage gates

The Barossa Council

Additional Design Information

Location Plan



Concept Plan





Flinders Ranges Streetscaping Implementation

The Flinders Ranges Council

The State Government is committed to investing in open space and public realm across South Australia, by supporting projects lead by local government. The Flinders Ranges Streetscaping Implementation project received funding in the 2020-21 Open Space and Places for People Grant Program, financed through the Planning and Development Fund.

Cost and Funding Contribution

Contribution Source	Amount (GST exclusive)
Council Contribution ¹	\$584,746
Other Contribution ²	\$567,049
Grant Contribution ³	\$584,745
Total Project Cost	\$1,736,540

1. Council's contribution is the direct investment toward the project, allocated from the council's budget. This can also include in-kind works where a monetary amount equivalent has been provided.

- 2. Other contributions can consist of funding support from community groups, as well as external funding from other State and Commonwealth Government grant programs. Additionally, this can include joint partnerships with other councils to achieve regional priorities.
- 3. Grant contribution is the funding amount provided to council by the Government of South Australia, financed by the Planning and Development Fund.

Project Duration

This project is to commence from July 2021 with anticipated completion in January 2023.* *Grant recipients are provided 18 months to complete the project. The project program and duration may be subject to change.

Project Description

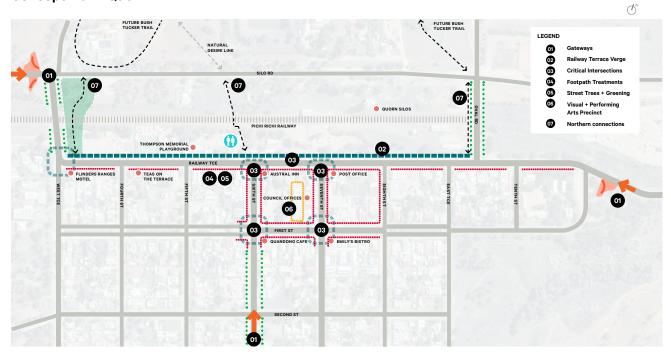
The project seeks to implement staged streetscaping works for the townships of Quorn and Hawker. Key elements of the project include:

- Reconfigurating and developing key intersections to enhance safe pedestrian access and enabling outdoor dining
- Implementing markers and signage at the township entryways
- Enhancing the local and tourist experience offered through improved amenity and functionality of the towns' open space areas and pedestrian networks
- ✓ Stimulating the region's economy by encouraging greater visitor numbers and promoting longer stays

The Flinders Ranges Council

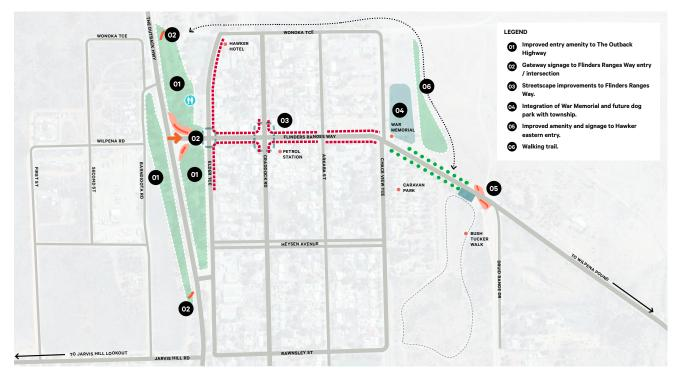
Additional Design Information

Concept Plan - Quorn



Concept Plan - Hawker

 \bigcirc



The Quorn Bush Tucker Walk Stage 2

The Flinders Ranges Council

The State Government is committed to investing in open space and public realm across South Australia, by supporting projects lead by local government. The Quorn Bush Tucker Walk Stage 2 project received funding in the 2020-21 Open Space and Places for People Grant Program, financed through the Planning and Development Fund.

Cost and Funding Contribution

Contribution Source	Amount (GST exclusive)
Council Contribution ¹	\$225,234
Other Contribution ²	\$0
Grant Contribution ³	\$205,234
Total Project Cost	\$430,468

1. Council's contribution is the direct investment toward the project, allocated from the council's budget. This can also include in-kind works where a monetary amount equivalent has been provided.

2. Other contributions can consist of funding support from community groups, as well as external funding from other State and Commonwealth Government grant programs. Additionally, this can include joint partnerships with other councils to achieve regional priorities.

3. Grant contribution is the funding amount provided to council by the Government of South Australia, financed by the Planning and Development Fund.

Project Duration

This project is to commence from July 2021 with anticipated completion in September 2022.* *Grant recipients are provided 18 months to complete the project. The project program and duration may be subject to change.

Project Description

The project seeks to extend the stage 1 Quorn Bush Tucker Walk through a pathway themed on bush foods from the region and their culinary and medicinal uses. Key elements of the project include:

- Providing opportunity for the community and visitors to learn about bush foods through interpretive signage at various plantings along the way
- ✓ Developing of a 1.25km trail that will become a 5km shared loop trail
- ✓ Installing outdoor exercise equipment along the pathway as well as lighting, seating and a picnic area with a water fountain and barbecue facilities
- Creating a shared use pathway that will be accessible by people of all ages and levels of mobility
- Providing a linkage between recreational, social and business precincts through an explorative shared use trail

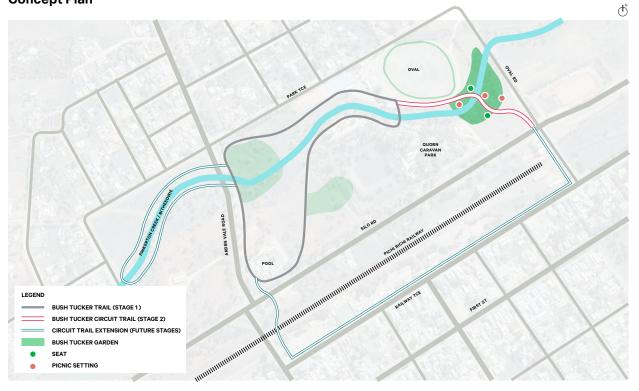
The Flinders Ranges Council

Additional Design Information

Location Plan



Concept Plan



Princes Park Community Recreation Hub Stage 1

Town of Gawler

The State Government is committed to investing in open space and public realm across South Australia, by supporting projects lead by local government. The Princes Park Community Recreation Hub - Stage 1 project received funding in the 2020-21 Open Space and Places for People Grant Program, financed through the Planning and Development Fund.

Cost and Funding Contribution

Contribution Source	Amount (GST exclusive)
Council Contribution ¹	\$411,500
Other Contribution ²	\$O
Grant Contribution ³	\$356,500
Total Project Cost	\$768,000

1. Council's contribution is the direct investment toward the project, allocated from the council's budget. This can also include in-kind works where a monetary amount equivalent has been provided.

2. Other contributions can consist of funding support from community groups, as well as external funding from other State and Commonwealth Government grant programs. Additionally, this can include joint partnerships with other councils to achieve regional priorities.

3. Grant contribution is the funding amount provided to council by the Government of South Australia, financed by the Planning and Development Fund.

Project Duration

This project is to commence from July 2021 with anticipated completion in July 2022.* *Grant recipients are provided 18 months to complete the project. The project program and duration may be subject to change.

Project Description

The project seeks to transform an inactivate area at the Princes Park into a vibrant green open space that will encourage recreation, enhance connectivity to other open space areas and create opportunities for the community to come together. Key elements of the project include:

- Implementing a community court that complements and connects to the broader Regional Sporting Precinct, nearby public transport and the community
- ✓ Increasing community access to green open space through planting shade trees and droughttolerant vegetation
- Promoting health, connection and wellbeing through unstructured recreation opportunities for community use
- Improving accessibility and safety for residents and visitors of all ages

Town of Gawler

Additional Design Information

Location Plan



Concept Plan

<u>9</u>



\bigcirc

Future masterplan surrounding stage 1

D	New entry at top of Nixon Tce
Ð	Upgrade / replace and realign Show Society sheds
9	Shared use internal road to service sheds
Ð	Relocate Pigeon Club facility
)	Community court, lawns & shelter
9	Shared use boulevard from Gawler Oval Station to Sport & Community Centre
D	Site-wide fence upgrade to consistent & visually permeable ty
)	Improve precinct service capacity and accessibility (wi-fi, power, water)
9	Adjusted width of Princes Park to accommodate compliant ju football/cricket oval
0	Improve entry / accessibility to Princes Park / Showgrounds for shared path

ior

om

Hamilton Reserve Rejuvenation

Town of Walkerville

The State Government is committed to investing in open space and public realm across South Australia, by supporting projects lead by local government. The Hamilton Reserve Rejuvenation project received funding in the 2020-21 Open Space and Places for People Grant Program, financed through the Planning and Development Fund.

Cost and Funding Contribution

Contribution Source	Amount (GST exclusive)
Council Contribution ¹	\$351,499
Other Contribution ²	\$0
Grant Contribution ³	\$319,825
Total Project Cost	\$671,324

1. Council's contribution is the direct investment toward the project, allocated from the council's budget. This can also include in-kind works where a monetary amount equivalent has been provided.

2. Other contributions can consist of funding support from community groups, as well as external funding from other State and Commonwealth Government grant programs. Additionally, this can include joint partnerships with other councils to achieve regional priorities.

3. Grant contribution is the funding amount provided to council by the Government of South Australia, financed by the Planning and Development Fund.

Project Duration

This project is to commence from July 2021 with anticipated completion in January 2022.* *Grant recipients are provided 18 months to complete the project. The project program and duration may be subject to change.

Project Description

The project seeks to upgrade Hamilton Reserve in Vale Park to ensure the park meets the needs of local residents and visitors who use the area on their journey through Linear Park. The project involves a long-term focus on vegetation and environmental improvement, as well as unstructured children's play and recreational facilities linking to the Linear Park Trail. Key elements of the project include:

- Increasing visitation and providing access to quality green open space to meet the demand amongst the growing population
- Providing inclusive unstructured recreation opportunities
- ✓ Improving nature conservation and biodiversity of the Linear Park Trail surroundings
- Identifying natural pedestrian routes and connections

Town of Walkerville

Additional Design Information

Location Plan



Concept Plan

(O)



DRAWING IS FOR ILLUSTRATIVE AUCHORES ONLY.

58





Government of South Australia Attorney-General's Department

W

