

# PROPOSAL TO INITIATE THE PREPARATION OF THE EYRE AND WESTERN REGIONAL PLAN

Preparation of Eyre and Western Regional Plan

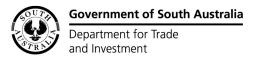
By the State Planning Commission (the Designated Entity)

\_\_\_\_\_(Signature Required)

**CHAIR, STATE PLANNING COMMISSION** 

Date: 28 October 2022

This Proposal to Initiate document forms the basis for the preparation of regional plans for the purpose of section 73(1)(a) of the *Planning*, *Development and Infrastructure Act 2016*.



### **Contents**

ATTA	CHMENTS	2
1.	INTRODUCTION	3
1.1.	Designated Entity for undertaking the preparation of regional plan	s4
1.2.	The purpose of regional plans	4
2. PL <i>A</i>	SCOPE OF THE PREPARATION OF EYRE AND WESTERN REGION AN6	IAL
2.1.	Affected Area	6
3.	STRATEGIC CONSIDERATIONS	6
3.1.	Alignment with Principles of Good Planning	6
3.2.	Alignment with State Planning Policies	7
3.3. Pla	····g·····g·····	and
4.	INVESTIGATIONS AND ENGAGEMENT	14
4.1.	Further investigations proposed	19
4.2.	Engagement already undertaken	23
	Engagomont and addy and of tancon	
4.3.		24
4.3. 4.4.	Governance framework	
	Governance framework	25
4.4.	Governance framework  Engagement Plan  PROCESS FOR PREPARATION OF REGIONAL PLAN	25 25
4.4. 5.	Governance framework  Engagement Plan  PROCESS FOR PREPARATION OF REGIONAL PLAN  Engagement Plan	25 25 25

#### **ATTACHMENTS**

- Attachment A Map of Affected Area
- Attachment B Alignment with State Planning Policies
- Attachment C List of Engagement to Date
- Attachment D Governance Arrangements
- Attachment E Timetable for the Preparation

#### 1. INTRODUCTION

The State Planning Commission (the Commission) is an independent body providing advice and leadership on all aspects of planning and development in South Australia. The Commission is responsible for preparing a regional plan for each region of state pursuant to section 64(1) of *the Planning*, *Development and Infrastructure Act 2016* (the Act)<sup>1</sup>.

#### **Planning Regions**

The Commission seeks to prepare new regional plans for all seven planning regions of the State pursuant to section 73(1)(a) of the Act. The State has been divided up into 7 proclaimed regions (refer to **Attachment A**), and a regional plan will need to be prepared for each of these:

- Eyre and Western (11 councils, Aboriginal Lands)
- Far North (4 councils, Outback Community Authority)
- Kangaroo Island (1 council)
- Limestone Coast (7 councils)
- Murray Mallee (8 councils)
- Yorke Peninsula and Mid North (11 councils)
- Greater Adelaide (26 councils).

This 'Proposal to Initiate' details the scope, relevant strategic and policy considerations, nature of investigations and engagement processes to be carried out for the preparation of the Eyre and Western Regional Plan. It also details the timeframes to be followed in undertaking the preparation of the regional plan.

The current regional plan for this region is the *Eyre and Western Region Plan* (2012). The plan was prepared by the Minister for Planning Minister for Planning (the Minister) and came into operation under the *Development Act* 1993 on April 2012. This plan remains in operation under the current Act until the new plan has been prepared by the Commission.

The Commission is required to undertake consultation in accordance with the Community Engagement Charter and make final recommendations to the Minister for Planning prior to consideration whether to approve, amend or refuse the proposed preparation of a regional plan.

-

<sup>&</sup>lt;sup>1</sup> Section 64 of the Act states: *If a joint planning board has been constituted in relation to an area of the state, the Regional Plan for that area must be prepared by the joint planning board-* No Joint Planning Boards have been established.

# 1.1. Designated Entity for undertaking the preparation of regional plans

In accordance with section 73(1)(a) of the Act, the Commission will be responsible for undertaking the preparation of regional plans. As a result:

- 1.1.1. The Commission acknowledges that it will be responsible for undertaking the preparation of regional plans in accordance with the requirements Act.
- 1.1.2. The Commission intends to undertake the preparation of regional plans by utilising professional expertise of:
  - Employees of the Department for Trade and Investment,
     Planning and Land Use Services (the Department)
  - Relevant government agencies
  - Local councils
  - Other specialist consultants.

#### 1.2. The purpose of regional plans

Regional plans establish a long-term strategic vision for the integrated delivery of land use, transport and other infrastructure, and the public realm.

The regional plan will identify sufficient land supply to support housing diversity, affordable living and employment growth over 30 years. It will contain clear principles for orderly development and the management of growth. It may include a hierarchy of places to guide the form and intensity of settlement and the prioritisation of the release of urban lands.

To remain relevant over time it may also provide scenario-based directions or actions that respond to economic growth, investment scenarios or other opportunities.

The plan will also identify 0 to 5 year actions, including recommendations about the amendment or establishment of other planning instruments available through the Act such as:

- Amendments to the Planning and Design Code (the Code) (spatial and policy considerations)
- Offset Schemes
- Design Standards
- Practice Guidelines
- Infrastructure Schemes.

Other actions may include (but are not limited to):

 Further strategic planning investigations - structure plans, master plans, growth plans

- Urban design frameworks
- Support for grant and funding from across governments
- Investigations on specific matters.

Actions may be proposed that are not the responsibility of the Commission.

The regional plans will recommend specific amendments to the Code with cadastral defined spatial mapping and specific textual amendments wherever possible.

There is an option for the Minister to make a change to the Code or initiate a Code Amendment on approval of a regional plan without further process (section 75 of the Act). This type of amendment must be in the form of boundary change to a zone or subzone and the application of an overlay.– To make such a change, the Minister must be satisfied that:

- the regional plan provided sufficient specificity through use of maps, spatial information, and description of the changes being proposed
- consultation has occurred is accordance with the Community Engagement Charter.

To ensure that the regional plan remains relevant, performance indicators and targets will be included. This will include a consistent set of metrics to measure implementation and success.

The Commission, in its annual report, will report on the delivery of actions identified in the regional plan.

#### **Development Assessment**

A regional plan cannot be used for the purposes of assessing Development Applications with the exception of a development requiring an Environmental Impact Statement (EIS) (sections 113 and 115 of the Act). During the EIS process, the expected effects of the development are considered against the provisions of the regional plan and the Minister has regard to these considerations in the final decision making.

#### Infrastructure Schemes

The Commission, in providing advice to the Minister on initiating an Infrastructure Scheme, must take into account any relevant regional plan (sections 163 (5) and 165 (5) of the Act).

# 2. SCOPE OF THE PREPARATION OF EYRE AND WESTERN REGIONAL PLAN

#### 2.1. Affected Area

The proposal seeks to prepare a regional plan for the Eyre and Western region, incorporating the following local government areas:

- City of Port Lincoln
- City of Whyalla
- District Council of Ceduna
- District Council of Cleve
- District Council of Elliston
- District Council of Franklin Harbour
- District Council of Kimba
- District Council of Lower Eyre Peninsula
- District Council of Streaky Bay
- District Council of Tumby Bay
- Wudinna District Council.

Attachment A contains a map of the Eyre and Western planning region.

#### 3. STRATEGIC CONSIDERATIONS

Regional plans will be prepared within a state, regional and local strategic setting, which includes:

- Principles of Good Planning under the Act
- State Planning Policies including those for Special Legislative Schemes
- Other relevant State Government strategic documents
- Local government strategic documents, such as structure plans and master plans.

#### 3.1. Alignment with Principles of Good Planning

Section 14 of the Act identifies Principles of Good Planning which support and enhance the state's liveability and prosperity, in ways that are ecologically sustainable, meet the needs, expectations and diversity of communities across the state. In particular, the following principles are most relevant to regional plans:

(a) long-term focus principles as follows:

- policy frameworks should be based around long-term priorities, be ecologically sound, and seek to promote equity between present and future generations;
- (ii) policy frameworks should be able to respond to emerging challenges and cumulative impacts identified by monitoring, benchmarking and evaluation programs;
- (f) investment facilitation principles as follows:
  - planning and design should be undertaken with a view to strengthening the economic prosperity of the State and facilitating proposals that foster employment growth;
  - (ii) the achievement of good planning outcomes should be facilitated by coordinated approaches that promote public and private investment towards common goals;
- (g) integrated delivery principles as follows:
  - (i) policies, including those arising outside the planning system, should be coordinated to ensure the efficient and effective achievement of planning outcomes;
  - (ii) planning, design and development should promote integrated transport connections and ensure equitable access to services and amenities;
  - (iii) any upgrade of, or improvement to, infrastructure or public spaces or facilities should be coordinated with related development.

### 3.2. Alignment with State Planning Policies

The State Planning Policies (SPPs) set out the state's overarching goals and requirements for the planning system. Under section 64(3) of the Act, regional plans must be consistent with any SPP (insofar as may be relevant to the relevant region or area).

The regional plans are the spatial application of the SPPs. The focus of implementing the SPPs have been on those areas that the SPPs speak to being part of the regional plan's implementation.

The Commission has identified all SPPs that can be spatially applied in regional plans (including those for Special Legislative Schemes). This has been done in co-ordination with the relevant state agencies that are custodians of each issue. Refer to the table in **Attachment B.** 

# 3.3. Alignment with Federal and State Government Strategies, Policies and Plans

Regional plans will have content that reflect whole of Government Strategies and Plans where relevant to implementing the SPPs and urban growth. They will not duplicate other documents.

Table 1 lists the Federal and State Government documents that have been identified for consideration as part of the regional planning process. This does not negate the opportunity to consider other State Government documents that come to light as part of the detailed investigation period.

**Table 1: Summary of Federal and State Government Documents** 

Document	Summary of relevance to regional plan		
Federal			
National Freight and Supply Chain Strategy (2019) Regional Strengths and Infrastructure Gaps Report: Regional Analysis South Australia (2022) Renewable Energy Atlas/Protected Matters THRIVE 2030	<ul> <li>The National Freight and Supply Chain Strategy aims to position Australia to meet its freight and supply chains challenges, including growing freight volumes; plateauing freight productivity and costs; new technologies like digitalisation, automation, electrification; and resilience to natural disasters, climate risks, cyber security and other threats.</li> <li>Regional Strengths and Infrastructure Gaps Report provides a national view of the diverse strengths and infrastructure gaps facing Australia's regions in order to enable the identification of priority areas for future planning and analysis.</li> <li>The Renewable Energy Atlas/Protected Matters tool assists in identifying areas within South Australia that are protected under the Environment Protection and Biodiversity Conservation Act 1999</li> <li>THRIVE 2030 is the national strategy for the long-term sustainable growth of the visitor economy.</li> </ul>		
State			
Attorney General's Department	The Aboriginal Affairs Action Plan, as well as South     Australia's Implementation Plan for the National Agreement		
Aboriginal Affairs Action Plan 2022	on Closing the Gap, emphasises the needs of Aboriginal people and the importance of land, culture and heritage to Elders and their communities.		
South Australia's Implementation Plan for the			

Document	Summary of relevance to regional plan	
National Agreement on Closing the Gap		
Department for Education 8 Year Enrolment Demand Forecast	The 8 Year Enrolment Demand Forecast will assist in the preparation of all state regional plans, by providing valuable statewide educational needs data and projections.	
Department for Energy and Mining (DEM) Energy and Mining Strategy (2020)	<ul> <li>The Energy and Mining Strategy provides policies and actions to underpin long-term sustainable growth of the energy and mining sectors. The sections of the Strategy that are of relevance to the preparation of the proposed regional plan are:         <ul> <li>The Gawler Challenge – Next Generation Mineral Systems Mapping</li> <li>Eyre Peninsula Link (270 km high voltage transmission line and electricity substation)</li> <li>Port Bonython - prospective hydrogen export hubs for blue and green hydrogen.</li> <li>South Australia's Electric Vehicle Action Plan</li> <li>Accelerated Discovery Initiative (ADI)</li> <li>2021 budget commits a record \$17.9 billion for roads, infrastructure and construction.</li> </ul> </li> </ul>	
Department for Environment and Water (DEW)  Climate Change Action Plan 2021-2025  Blue Carbon Strategy for South Australia  Waste Strategy 2020-25	<ul> <li>The Climate Change Action Plan 2021-2025 establishes the role of Planning and Land Use Services (PLUS) and climate change through:</li> <li>aligning transport and urban planning with low emissions transport outcomes</li> <li>strengthening climate smart planning, building and design policies and their implementation in the planning system</li> <li>promoting opportunities to encourage the private and public sectors to go 'beyond compliance' in climate smart design.</li> </ul>	
Water Security Statement 2022	<ul> <li>The action plan explicitly mentions regional plans in key objective 5, action 5.2 - Embed strategic climate impact assessment into Regional Plans.</li> <li>The Blue Carbon Strategy for South Australia is to be considered for all regional plans that include coastal areas. The</li> </ul>	
	strategy will provide the regional plan with valuable strategic information and actions that may influence the targets and outcomes contained within the regional plan.  • The Water Security Statement 2022 provides critical water security data for each region. The statement will provide the regional plan with valuable strategic information and actions that	

Document	Summary of relevance to regional plan	
DEW Strategies and Guidelines Landscape SA State Landscape Strategy Eyre Peninsula Regional Landscape Plan 2021- 2026	<ul> <li>may influence the targets and outcomes contained within the regional plan.</li> <li>DEW are responsible for a number of Strategies and Guidelines covering themes such as climate change, coasts, crown land, ecosystem conservation, fire management, world heritage areas, floods, Green Adelaide, heritage, native vegetation, parks, reservoirs, water and soils, and land management.</li> <li>Prepared in line with the requirements of the Landscape South Australia Act 2019, the landscape plans identify the challenges and priorities for landscape management in their respective</li> </ul>	
National Parks and Wildlife Service (South Australia)  Management Plans  West Coast Bays Marine	regions including: o Climate resilience o Water management o Sustainable land management o Protecting and enhancing biodiversity o People and partnerships	
Park (2012) Investigator Marine Park (2012) Thorny Passage Marine Park (2012) Sir Joseph Banks Group Marine Park (2012) Neptune Islands Group (Ron and Valerie Taylor) Marine Park (2012) Gambier Islands Group Marine Park (2012) Franklin Harbor Marine Park (2012)	<ul> <li>Regional priority document sets the high-level vision, strategic priorities and focus areas for the region to achieve sustainable landscape management. This includes water, sustainable agriculture, pest plants and animals, biodiversity and community. The Landscape Plan also divides the region into five subregions:         <ul> <li>Spencer (Whyalla);</li> <li>Central Eyre (includes Cowell, Cleve, Kimba, Wudinna and Lock);</li> <li>Far West (includes Ceduna, Streaky Bay, Minnipa, Venus Bay and Smoky Bay);</li> <li>Southern (includes Port Lincoln, Tumby Bay, Cummins and Coffin Bay); and</li> <li>Musgrave (includes the towns of Elliston and Lock).</li> </ul> </li> <li>The Management Plans provide the statutory basis for the management of the Upper Gulf St Vincent Marine Park. Including the english representation of zenes in the Management Plan</li> </ul>	
Upper Spencer Gulf Marine Park (2022) Far West Coast Marine Park (2012) Nuyts Archipelago (2022)	the spatial representation of zones in the Management Plan. Includes identification of sanctuary areas, recreational fishing spots, habitat protection zones and General Managed Use Zones.	
Department for Infrastructure and Transport (DIT)	The Functional Hierarchy for SA's Land Transport Network document identifies which corridors are important for different modes of transport. It guides the use of road and rail space to	

Document	Summary of relevance to regional plan	
Functional Hierarchy for SA's Land Transport Network High Productivity Vehicle Network Area Studies for the Far North and Eyre Peninsula DIT Forward Work Plan 2021-2024 Green Infrastructure Commitment (2021)	<ul> <li>improve safety and efficiency for users of the transport network and has a direct relationship with all state regional plans.</li> <li>High Productivity Vehicle Network – the Eyre Highway is part of this network.</li> <li>The Area Studies for the Far North and Eyre Peninsula are relevant to the preparation of the Eyre and Western Regional Plan.</li> <li>The DIT Forward Work Plan – Major Programs 2021-2024 are to be considered during the preparation of this regional plan as it details major infrastructure works for across the state.</li> <li>The Green Infrastructure Commitment lists four focus areas and six commitments that align to all state regional plans</li> </ul>	
Department of Primary Industries and Regions (PIRSA)  Strategic Plan 2021-2025 Regional Development Strategy 2021	<ul> <li>PIRSA's Strategic Plan 2021-2025 is the overarching document that provides strategic priorities, aims and outcomes to advance the prosperity of South Australia's primary industries, their communities and regions. This is relevant to all regions.</li> <li>The Regional Development Strategy 2021 seeks to deliver a plan for future investment, support and priorities to shape the future of the state's regions over the long term, as well as a mechanism to regularly engage regional representatives and consider both immediate and future priorities over time. This is relevant to all regions.</li> </ul>	
Environmental Protection Authority (EPA)  Strategic Directions 2018- 2022  Good for Environment, Good for Business  National Environment Protection Measures (NEPMs)  EPA Guidelines	Strategic Directions 2018-2022 sets the long-term vision and objectives for the EPA that will guide the development and application of modern and innovative approaches to tackle environmental challenges. The directions ensure that efforts are aligned to whole-of-government priorities and expectations from the community and industry.  Good for Environment, Good for Business showcases how successful, innovative businesses can co-exist with the expectations of the local community, delivering environmental improvements, and investing in jobs and growth for the wellbeing and prosperity of all South Australians.  NEPMs outline agreed national objectives for protecting or managing particular aspects of the environment.  The EPA have a number of Guidelines covering environmental issues such as site contamination, water quality, air quality, radiation, noise, waste and recycling, planning, aquaculture and climate change.	

Document	Summary of relevance to regional plan	
Inclusive SA State Disability Inclusion Plan 2019-2023	The State Disability Inclusion Plan 2019-2023 includes an aim to increase accessibility to public and community infrastructure, transport, services, information, sport and recreation and the greater community across all regions.	
Infrastructure SA  20-Year State Infrastructure Strategy	The 20-Year State Infrastructure Strategy has a direct relationship with all state regional plans, as it provides strategic direction for digital, education, health, housing, justice, tourism, sport and cultural, transport and utility infrastructure across the state.	
Office for Recreation, Sport and Racing (ORSR)  State Sport and Recreation Infrastructure Plan 2020- 2040  Game On – Getting South Australia Moving	<ul> <li>The State Sport and Recreation Infrastructure Plan 2020-2040 has a direct relationship with all regional plans, as it provides direction and strategic approaches for sporting and recreational infrastructure across the state.</li> <li>The Game On strategy seeks high quality and accessible public open spaces and to improve the accessibility, connectivity and safety of active transport opportunities, which is relevant to all regions.</li> </ul>	
PLUS  Current Code Amendments and Development Plan Amendments  Climate Change for Regional Plans 2021	<ul> <li>Desktop research will include investigating whether there are currently any Code Amendments or outstanding DPAs in progress relating to the Eyre and Western region.</li> <li>In 2021 preliminary work was undertaken to investigate climate change issues (challenges and opportunities) across the regions, with the intention to produce climate change-related content for the regional plans. This culminated in a series of reports with recommended policies and other content to include in the regional plan for each of the seven planning regions. The recommended content will help identify and describe the key changes projected for each region and how these are likely to impact regional communities, industries, infrastructure and the natural environment.</li> </ul>	
SA Fire & Emergency Services Commission Stronger Together: South Australia's Disaster Resilience Strategy	Identifies areas susceptible to natural hazards and considers risk mitigation and adaptation strategies.	
SA Health State Public Health Plan 2019-2024	The State Public Health Plan 2019-2024 promotes building stronger communities and healthier environments, protecting against public and environmental health risks and responding to climate change.	

Document	Summary of relevance to regional plan	
South Australia's Plan for Aging Well 2020-2025 SA Health and Wellbeing Strategy 2020 - 2025	<ul> <li>South Australia's Plan for Aging Well 2020-2025 includes the following themes for action:</li> <li>Making homes more flexible to people's changing needs and wants over time</li> <li>Models and options for creating homes that suite a greater diversity of needs and aspirations</li> <li>Affordable and accessible homes.</li> <li>The SA Health and Wellbeing Strategy 2020 - 2025 has a direct relationship with all regional plans. The strategy identifies 'creating healthier neighbourhoods and communities' as a key contributor to achieving its health and wellbeing vision for the state. In addition, the table of planned works for hospital and health care facilities across the state, this may influence the targets and outcomes contained within the regional plan.</li> </ul>	
South Australian Housing Authority (SAHA)  Our Housing Future 2020- 2030  South Australian Aboriginal Housing Strategy 2021- 2031	<ul> <li>The Our Housing Future 2020-2030 strategy has a direct relationship with all state regional plans as it provides direction and strategic approaches for housing across the state.</li> <li>The South Australian Aboriginal Housing Strategy 2021-2031 has a direct relationship with all state regional plans as it provides direction and strategic approaches for a collaborative approach to addressing Aboriginal housing challenges across the state.</li> </ul>	
South Australian Tourism Commission (SATC) South Australian Visitor Economy Sector Plan 2030	Sections of the South Australian Visitor Economy Sector Plan 2030 are of relevance to the preparation of all state regional plans. It provides an understanding of the value, strategic direction and regional targets for tourism, within each region and provides an opportunity to outline and prioritise actions relating to individual regions.	
Wellbeing SA  South Australian Walking Strategy 2022-2032	The South Australian Walking Strategy 2022-2032 incorporates new and innovative cross-sector actions to plan, build, promote and maintain suitable walking environments that foster a culture of walking, which is relevant in all regions.	

#### 4. INVESTIGATIONS AND ENGAGEMENT

The goal of the regional plan process is to collaborate with key stakeholders to identify the spatial planning future of the region.

The Department has liaised with each council, Eyre and Western Regional LGA and Eyre and Western Economic Development Board (EDB) to identify investigations that have prepared and are relevant for consideration in preparing the regional plan. Council strategic documents such as structure plans and master plans will be considered and may be incorporated into the regional plans and the Department will liaise with councils on doing this.

The following documents have been identified as providing information that will be considered and potentially incorporated into the Eyre and Western Regional Plan.

Table 2: Council, Regional and EDB investigations

Title	Summary of relevance to regional plan	Engagement to date
District Council Lower Eyre Peninsula Coffin Bay Master Plan	Investigated current and projected population, tourism opportunities, dwelling and accommodation trends, site features, and strategic land parcels to support sustainable growth into the future for the Coffin Bay township	Public consultation included two rounds: an online survey and community drop in service undertaken in February and July 2021.
District Council Lower Eyre Peninsula Strategic Pan (2020- 2030)	Vision and values for the council and the community over ten years with goals and actions identified focused on liveability, economy, community and natural environment.	Public consultation included a community survey through the third quarter of 2019. The results of the survey were presented at three workshops in Cummins, Coffin Bay and Port Lincoln.
City of Port Lincoln Strategic Directions Plan (2021-2030)	Vision and aspirations for the City of Port Lincoln with five goals including economic growth, liveable and active communities, governance and leadership, sustainable environment and community asses and place making.	Public consultation included a variety of engagement activities with various stakeholder groups to reflect the vision for the City of Port Lincoln.

Title	Summary of relevance to regional plan	Engagement to date
City of Port Lincoln Port Lincoln and Southern Eyre Peninsula Tourism Strategy (2018-20)	The strategy incorporates the Southern Eyre region to boost the region as a tourism destination, deliver on the visitor expectations and provide a consistently high standard in infrastructure, product offerings, attractions and experiences. Also includes an associated Implementation Plan.	Public consultation included stakeholder workshop in February 2018 with identification of key opportunities and challenges for the region.
City of Port Lincoln City Image Urban Design Action Plan	Short and medium term actions for council on a structured approach to the urban design attributes and priorities for the City.	No public consultation identified.
City of Port Lincoln Precincts Master Plan (September 2020) Foreshore Concept Plan (June 2021) Implementation Strategy (September 2020)	Precincts Master Plan (September 2020) and Foreshore Concept Plan (June 2021) Overarching Master Plan for the CBD, Foreshore and Marina. Port Lincoln's established vision for "A progressive, vibrant and safe coastal city that is an attractive place in which to live, work and grow". Implementation Strategy (September 2020) Strategy to achieve the long-term objectives of the Precincts Master Plan over a period of time through coordinated projects and activities.	Public consultation included engagement with key stakeholders and the community in December 2018 and involved a two-day Co-Design Workshop.  A follow up community consultation was carried out in late 2019 to seek feedback from the ideas, proposals and recommendations in the Precincts Master Plan.
City of Port Lincoln Flood Mapping (2018)	Study to define the extent of inundation and categorise the potential hazard resulting from a series of design storm events within the township.	Public consultation include engagement occurred with key stakeholders and the community in December 2018 and involved a two-day Co-Design Workshop.
City of Port Lincoln Open Space Strategy 2021-2026	Open space strategy to ensure the public open space network is managed and developed in a coordinated and sustainable way. Includes key opportunities for conservation/biodiversity, amenity, utility, transport and access and tourism.	Public consultation included community consultation on previous drafts of this strategy.
District Council of Franklin Harbour	A review of the previous Development Plan which included a	Public Consultation included public

Title	Summary of relevance to regional plan	Engagement to date
Franklin Harbour Development Plan Review	Development Plan Amendment. The review still includes unresolved zoning changes that could be considered in the regional plans.	inspection of documents from July-September 2019.
City of Whyalla Strategic Plan (2021-2030)	Vision and goals for the council to support the community of Whyalla and includes overarching high –level Master Plan with key priorities.	No public consultation identified.
City of Whyalla Foreshore Master Plan (2021)	The Master Plan seeks to improve the Whyalla Foreshore and surrounding precinct to harness economic, recreation and tourism development opportunities for the city.	Public consultation included online visioning with key stakeholders – April 2021. A three day co-design workshop with key stakeholders and community (in Whyalla) was also undertaken.
Wudinna District Council Wudinna Structure Plan (2015)	Structure Plan to inform future projected growth in association with the Central Eyre Iron Project. *the CEIP was approved in 2017 but has not commenced*	No public consultation identified.
District Council of Streaky Bay (2010) Township Master Plan	Master Plan to create a cohesive, community endorsed framework to guide investment and the development of public and privately owned land. The Master Plan will also be used as a basis for capital works grant funding, and may form the basis of amendments to council's Development Plan.	Public consultation included two rounds of consultation, including the presentation of the draft master plan in the second round.
District Council of Streaky Bay Our Strategic Future 2020-2040	Strategic direction for the council over the next 20 years including priorities for the community, economy, environment and infrastructure.	Public consultation included a 'what we heard report'.
District Council of Streaky Bay Aerodrome Master Plan (2016-2036)	The Aerodrome Master Plan is developed to set out a long term framework for the development and maintenance of existing and future facilities. The Master Plan is proposed to cover a 20 year planning horizon between 2019 and 2039.	Public consultation included direct consultation with stakeholders including council, RDA and RFDS.

Title	Summary of relevance to regional plan	Engagement to date
District Council of Elliston Elliston Master Plan (June 2022)	The Master Plan is to ensure the development of Elliston over the next decade is sustainable, achievable and manageable. The report will provide an outline as to how the Plan can be implemented, through quickwins and longer term goals whereby further detailed planning is required.	Public consultation included two phases - one community directed, the other focussed at key stakeholders within the town.
District Council of Tumby Bay Strategic Plan (2020-2030)	Ten year vision for the district and community to 2030, with four themes to guide growth, including a harmonious balance between lifestyle and growth, connected, vibrant and empowered communities, A strong diverse and local economy and quality service and Infrastructure.	Public Consultation included a Community survey (May 2019) and workshop.
District Council of Tumby Bay Tumby Bay Sustainable Future Structure Plan (July 2013)	The Structure Plan reviews the proposed land use and growth patterns of the area including an analysis of infrastructure, new and existing transport networks and broad objectives and performance standards.	Public Consultation was undertaken by council in late 2012 and early 2013.
Port Neil Structure Plan (2013)		Public Consultation was undertaken in mid-2013.
District Council of Tumby Bay Tumby Bay Foreshore Protection Design Report (2014)	Report on the projected problems arising from climate change and sea level rise that are affordable and likely to be more acceptable to the local community.	Public consultation was undertaken in October 2013 and involved public and state agencies.
District Council of Tumby Bay Tumby Bay Urban Design Framework and Master Plan (2015)	Reviewed the whole township and involved with the preparation of more detailed master plans for key public spaces including the Tumby Bay Recreation Reserve and the Foreshore Reserve.	Public consultation was undertaken over three days in March 2015
District Council of Kimba Strategic Management Plan (2021-25)	A plan for the future operation of the council that reflects the Vision, Goals, Objectives and Actions of the Kimba Community.	No public consultation identified.
District Council of Cleve	Outlines the District Council of Cleve's Vision, Goals and Strategies for the period through 2020 to 2025.	Public consultation included a community

Title	Summary of relevance to regional plan	Engagement to date
Strategic Plan 2020-2025	In practical terms, the Plan defines what council endeavours to achieve over this five year period.	survey and mail out across the district.
Spencer Gulf Cities Housing Survey Report and Findings	Housing review of the Upper Spencer Gulf region. Includes a review of residential accommodation for temporary and permanent workers across the region. Identifies the immediate and long-term housing needs, challenges and potential opportunities.	Significant consultation with local and state government, RDA and local service providers and employers.
Upper Spencer Gulf Common Purpose Group Regional Transport Infrastructure Plan 2018	This report identifies eleven industries of the future, building on the assets and strengths of the Upper Spencer Gulf (USG) region which are intrinsically related to and supported by transport networks within the region.  This document identifies the transport needs and opportunities which impact on the Cities of Port Augusta, Port Pirie and Whyalla that have emerged from previous studies in the context of the challenges facing the region. These projects are prioritised at a high-level according to their ability to serve the demands on the transport network and help the USG region achieve its wider stated goals and objectives.	Extensive consultation with business and other regional stakeholders.
Upper Spencer Gulf Common Purpose Group Transforming the Upper Spencer Gulf	Strategic document that seeks to provide guidance relative to capitalising and building upon the strengths of the Upper Spencer Gulf. The Strategy is seeking to support and lead the region's transformation towards a competitive, vibrant and self-reliant economy and community. It identifies the Upper Spencer Gulf as a transforming region with a focus on becoming a renewable energy hub.  The strategy also flags several other industries where significant opportunities exist, including:  - Defence - Arid agriculture and innovation	Significant consultation with regional stakeholders including local government, state government agencies, business and service providers.

Title	Summary of relevance to regional plan	Engagement to date
	<ul> <li>Intermodal transport and logistics</li> <li>Event, cultural and marine-based tourism</li> <li>Public sector and regional service delivery</li> <li>Higher education and research</li> </ul>	
Regional Development South Australia (RDSA)  The Regional Blueprint  Living – WELL Whyalla's	Provides an overview of regional SA and a fully scoped investment pipeline from conceptual through to shovel ready projects.	Extensive consultation with business and other regional stakeholders.
Eyre Peninsula Local Government Association (EPLGA)  Eyre Peninsula Strategic Plan (2019)	Reviews megatrends and regional priorities and actions for the region for living, working and investing in the Eyre Peninsula. Four possible scenarios are presented for plausible future scenarios for the Eyre Peninsula.	Extensive consultation with business and other regional stakeholders.

#### 4.1. Further investigations proposed

#### **Upper Spencer Gulf Structure Planning**

In addition to the strategic investigations being undertaken by councils, there are structure planning investigations being undertaken by PLUS for the Upper Spencer Gulf (USG) in partnership with Spencer Gulf Cities, recognising that the region is attracting significant investment from both private enterprise and Government.

- Economic analysis and strategic land use investigations have been undertaken for the Port Augusta council area. These investigations provide a 'snapshot' of the area and growth opportunities and constraints for Port Augusta.
- The growth anticipated as a result of significant developments in the area is anticipated to have a major impact on employment and population patterns, with broader impacts on the community in terms of infrastructure and housing.
- These investigations consider populations and employment growth scenarios based on potential investment in a Hydrogen Hub at Whyalla (which would have flow-on effects for Port Augusta and surrounds).

 These investigations and the associated recommendations and associated recommendations will be reviewed and will provide significant input into the Far North Regional Plan.

In addition to the investigations already undertaken and identified above, the table below outlines what additional investigations that will be undertaken to support the preparation of Eyre and Western Regional Plan.

Additional investigations (beyond those listed below) are likely to be identified through the regional planning Process and with further engagement with stakeholders.

**Table 3- Further Investigations to Occur** 

Further investigations proposed	Agency/organisation	Explanation of how the further investigations align to the regional plan
Population and demographics analysis	PLUS	Identifies the existing and projected population and demographic base of the region and of key towns and settlements based on Census and Australian Bureau of Statistics data and information. This will provide contextual information about the region and assist in setting the future vision and other provisions in the regional plan.
Infrastructure delivery framework	PLUS	Identifies the key infrastructure requirements for the future vision for the region and assigns clear actions and responsibilities for timing and delivery.
Performance targets	PLUS	Identifies key targets or other success monitoring measures associated with achieving the vision, provisions or actions outlined in the regional plan.
Housing diversity and supply study	PLUS	Identifies ways to enhance the current planning policy framework in the Code to enable greater diversity and supply of dwelling typologies within regional areas.  This is to assist in addressing housing shortages and/or lack of affordable

Further investigations proposed	Agency/organisation	Explanation of how the further investigations align to the regional plan
		accommodation opportunities in the regions which is a critical problem identified by State Government more broadly.
Activity centre study	PLUS	Identifies whether the current centres planning policy framework within the Code (including current hierarchy) is contemporary and appropriate.
Climate change provisions	PLUS	In 2021 preliminary work was undertaken to produce climate change-related content for regional plans. This culminated in a series of reports with recommended policies and other content to include in the regional plan for each of the seven planning regions. Further investigations are required to identify specific provisions to include in the draft regional plans based on the recommended content provided in the reports.
Water and infrastructure corridors initiative	Department for Environment and Water ; Department for Energy and Mining	Identifies and protects future strategic infrastructure facilities and associated infrastructure requirements to support growth, new technologies and changing demands.
Establishment of Renewable Energy Zones (REZs)	Department for Energy and Mining	Identifies REZs and will assist in planning to minimise potential impacts of incompatible land uses, manage risk to public safety, the environment and security of energy supply.
Flood Hazard Mapping and Assessment Project	Department for Environment and Water	Will identify areas susceptible to natural hazards and consider risk mitigation and adaptation strategies.
Bushfire Hazard Spatial Layer Mapping Project	Department for Environment and Water	Will identify areas susceptible to natural hazards and consider risk mitigation and adaptation strategies.
Adaptive Reuse Guidelines for State Heritage Places	Department for Environment and Water	Regional plans should identify areas of regional character and significance that are dormant or are vacant.

Further investigations proposed	Agency/organisation	Explanation of how the further investigations align to the regional plan
Critical Habitat and Archaeology Overlays	Department for Environment and Water	Development of point data for select settlement peripheries to inform appropriate growth fronts and assists in appropriate conservation of areas and places of biodiversity and cultural heritage significance.
Review of the Functional Hierarchy of South Australia's Land Transport Network	Department for Infrastructure and Transport	Reviews and identifies which corridors are important for different modes of transport across the state.
Review of the High Productivity Vehicle Network	Department for Infrastructure and Transport	Reviews and identifies the High Productivity Vehicle Network across the state.
Eyre and Western Area Plan	Department for Infrastructure and Transport	Provide long-term transport planning for regions, including providing strategic context and prioritisation for transport initiatives – currently in development.
SA Freight Study	Department for Infrastructure and Transport	Provides a blueprint for transport infrastructure development, focusing on freight movements within South Australia
Primary Production Priority Areas Mapping (PPPA)	Department of Primary Industries and Regions	Ensures that key assets underpinning the region's current and potential future primary industry development in agriculture, forestry, fisheries and aquaculture are identified and protected.
Draft SA Health Infrastructure Strategy	Department for Health and Wellbeing	Consideration should be given to identifying future strategic infrastructure corridors and facilities requiring protection, including setting aside appropriate land to accommodate increases or changes to regional growth, new technologies and changing demands.
Cummins Township Master Plan	District Council of Lower Eyre Peninsula	Master Plan to Identify opportunities and provide guidance for future development of the

Further investigations proposed	Agency/organisation	Explanation of how the further investigations align to the regional plan
		Cummins township. Expected in (November 2022)
Economic Growth Strategy	District Council of Lower Eyre Peninsula	Development of strategy to look at growth options for the district. Expected in (December 2023).
Elliston Windfarm (Proposal)	Ausker Energy	Construction of a renewable energy (150 tower windfarm) between Elliston and Sheringa on SA West Coast.
Franklin Harbour Growth Strategy	District Council of Franklin Harbour/ URPS	Council has engaged URPS to undertake a strategy, this will provide: assessment of land supply, identification of opportunities for future growth, land uses and zoning review.  Expected in (October 2022).
Franklin Harbour Master Plan Update	District Council of Franklin Harbour	Council is undertaking a review of their 2010 Master Plan. Expected in (December 2023).
Whyalla Economic Analysis and Strategic Land Use Investigation	PLUS/Aurecon	Economic analysis and strategic land use investigations for the City of Whyalla, including Point Lowly and Port Bonython.  Report to inform the preparation of a Structure Plan for the Upper Spencer Gulf in the regional plans.

#### 4.2. Engagement already undertaken

Significant preliminary engagement has occurred with key stakeholders. The purpose of this engagement has been to:

- Inform and prepare stakeholders for the upcoming regional planning process.
- Gather information for preparing this initiation.

- Collecting community leader information for planning for engagement.
- Gathering constraints and opportunities mapping from government agencies.
- Setting up governance arrangements with stakeholder groups.

Refer to **Attachment C** for a list of engagement that has occurred to date.

#### 4.3. Governance framework

Through the Local Government Association of South Australia, Regional Local Government groups have been established. These Local Government Groups will play an important role in providing information and feedback to the Commission during the regional planning Process as representatives of councils in the region. The Eyre Peninsula Local Government Association (EPLGA) and Spencer Gulf Cities (SGC) are the relevant associations in the Eyre and Western region.

The Commission has endorsed a Memorandum of Understanding (MoU) for the preparation of the regional plan. The MoU is likely to be entered into between the Commission and the EPLGA and SGC in late 2022, following the Local Government elections.

The agreement states that throughout the Regional Planning Program:

- The Commission will keep the associations regularly updated and informed of the progress of the Regional Planning Program as relevant.
- The EPLGA and SGCLGA group will:
  - drive and lead engagement and discussion with their local communities (either through member councils or otherwise); and
  - where possible, manage feedback and input from member councils into one consistent message or policy position across their respective region or local government areas.

The Commission and the Department will also work with council administration as required to seek their input on the investigations, data, analysis and other regional matters.

An overview of the Governance arrangement for the development of regional plans is provided in **Attachment D**.

#### 4.4. Engagement Plan

In addition to the engagement already undertaken and identified above, an Engagement Plan for the preparation of the Eyre and Western Regional Plan has been developed in accordance with the Commission's Community Engagement Charter.

The purpose of undertaking further engagement during the preparation of the regional plan is to:

- Develop a regional plan that reflects the vision and aspirations of the community to help guide how development is undertaken in the longer-term.
- Have authentic conversations to ensure the regional plan is able to be delivered 'on the ground' and has a positive and meaningful impact.
- Raise awareness and build capacity within the community about the planning system and enable them to better participate in the planning of their region.
- Have broad reach to enable those who are interested to contribute, while also having more targeted conversations creating depth to work through the range of planning issues facing the region.
- Build on work that has already been undertaken within each region.

#### 5. PROCESS FOR PREPARATION OF REGIONAL PLAN

#### 5.1. Engagement Plan

The preparation of the Regional Plan will occur in accordance with the Community Engagement Charter and *Practice Direction 2 – Consultation on the Preparation or Amendment of a Designated Instrument* (Practice Direction 2).

The Commission will prepare an Engagement Plan prior to the commencement of engagement to be undertaken during the preparation of the regional plan.

The proposed approach for development of the six country regional plans, and associated engagement plans, is proposed to occur in four phases:

- 1. Preparation
- 2. Visioning/priority setting
- 3. Formal consultation
- 4. Communicating the 'final' plan and review process.

#### **Engagement Report**

Once engagement on the preparation of the regional plan is complete, the Commission will prepare an Engagement Report under section 73(7) of the Act.

The Commission must ensure that a copy of the Engagement Report is furnished on the Minister and also published on the PlanSA portal. This will occur in accordance with <a href="Practice Direction 2 - Preparation">Preparation</a> and Amendment of Designated Instruments (plan.sa.gov.au).

The Commission will provide a report to the Environment, Resources and Development Committee of Parliament under section 74(3) of the Act. This report will provide information about the reason for the preparation of the regional plan, the consultation undertaken during the preparation of the regional plan and any other information considered relevant by the Commission.

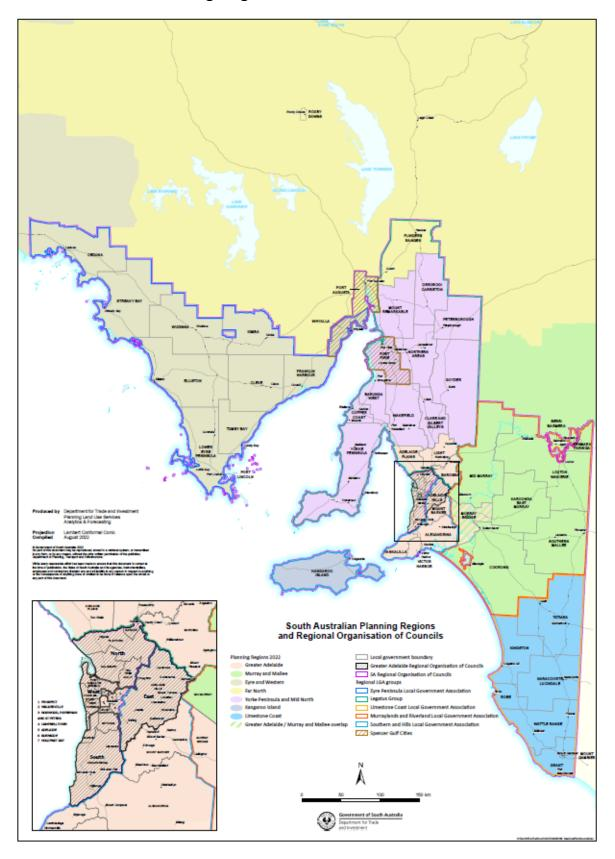
#### 5.2. Preparation of Regional Plan Timetable

The preparation of the Limestone Coast Regional Plan is intended to be undertaken in line with the timeframe outlined in **Attachment E**.

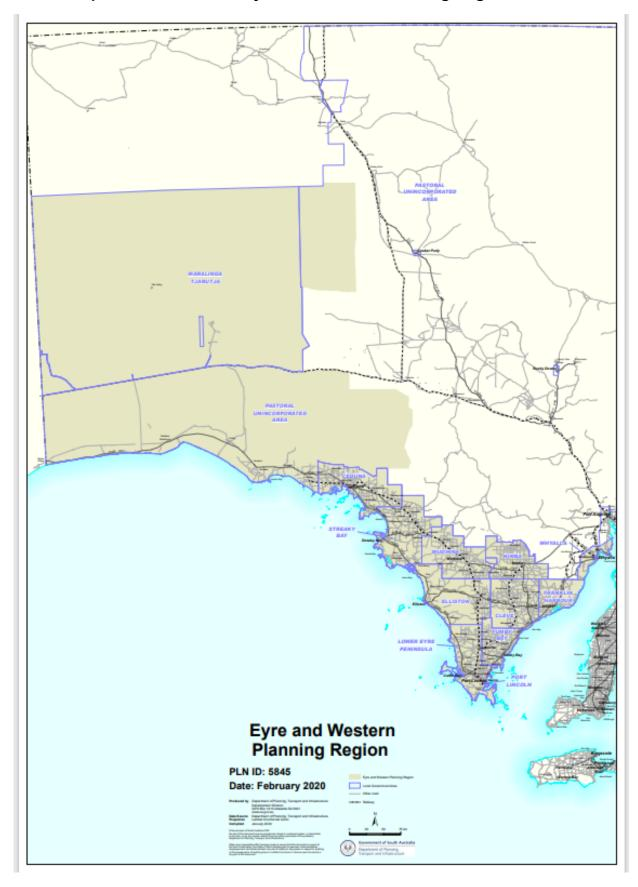
#### **ATTACHMENT A**

### **Map of Affected Area**

# **South Australian Planning Regions**



Map of Affected Area - Eyre and Western Planning Region



#### **ATTACHMENT B**

#### **Scope of State Planning Policy Consideration**

Summary of State Planning Policies (SPP) to be addressed in the regional plans.

Although interconnected, for the purposes of regional planning, the SPPs have been separated into four themes:

- a. People, Housing and Liveability
- b. Productive Economy
- c. Natural Resources, Environment and Landscapes
- d. Infrastructure and Transport.

## **Theme: Productive Economy**

#### **SPP 8 – Primary Industry**

Regional plans should implement SPPs by ensuring that key assets underpinning the region's current and potential future primary industry development in agriculture, forestry, fisheries and aquaculture are identified and protected. At the edge of urban areas, and wherever primary production meets other sensitive land use types, consideration should also be given to measures that equitably manage that interface

#### **SPP 9 – Employment Lands**

Regional plans should implement SPPs by identifying existing and future sites for employment lands, strategic transport corridors, intermodal facilities and infrastructure requirements that support employment. Plans should also seek to reinforce clustering around key nodes and activity centres that are well-serviced by public transport, connected to priority freight routes and provide an attractive place to work.

#### **SPP 10 – Mineral and Energy Resources**

Regional plans should identify mineral and energy resource areas, associated infrastructure, including connections via strategic access routes, transport corridors and pipelines. Strategies to minimise the impacts of encroachments by incompatible land uses should be identified to manage risk to public safety, the environment and security of energy supply.

# Theme: Natural Resources, Environment and Landscapes

Regional plans should implement SPPs by identifying areas that have state or national environmental significance and are protected by legislation. This includes protected public lands such as conservation parks and marine parks; private protected lands (such as those under Heritage Agreements); areas of native vegetation; and listed wetlands.

#### SPP 4 - Biodiversity

Any studies on the biodiversity value of areas should be considered and, where possible, corridors important for the movement of wildlife should be identified. Plans may also identify modified landscapes that have significant environmental values which can co-exist with other land uses such as primary production and tourism.

#### **SPP 5: Climate Change**

Regional plans should specify broad policy settings that promote resilient, liveable urban form/design. Plans should consider the impact of climate change on vulnerable communities and locations; identify potential mitigation measures; and determine appropriate locations for future development. Plans may also identify opportunities for green technologies and industries that reduce reliance on carbon-based energy supplies and increase opportunities for carbon storage.

#### **SPP 13 - Coastal Environment**

Regional plans should identify areas subject to coastal hazards such as sea-level rise; flooding and storm surges; mangrove and wetland-based mosquito and midge issues; and coastal retreat.

#### **SPP 14 - Water Security and Quality**

Regional plans should identify areas for the growth and location of future development and associated short and long-term water infrastructure requirements and serviceability.

#### **SPP 15 - Natural Hazards**

Regional plans should identify areas susceptible to natural hazards and considering risk mitigation and adaptation strategies. The identification of new growth areas should seek to avoid natural hazards.

#### **SPP 16 - Emissions and Hazardous Activities**

Regional plans should identify the location of its industrial land uses in addition to any other contributors to emissions and/or hazardous activities. Separation distances and the areas for both compatible and restricted development should be identified.

#### State Planning Policy 19 - Special Legislative Scheme - Marine Parks Act 2007

Regional Plans should implement the SPPs by identifying areas to be preserved and protected from further development and areas for the intensification of development.

#### To be mapped:

- Areas for ongoing protection within the marine environment should also be identified and where possible mapped.
- Areas suitable for coast related recreation activities, aquaculture, recreational fishing, jetties, mooring/boating facilities should also be identified and mapped where possible.

# Theme: People, Housing and Liveability

#### **SPP 1: Integrated Planning**

Regional plans should ensure that future growth is identified in a way that can be supported by infrastructure. The logical sequencing of development is important to the cost-effective delivery of infrastructure and in maximising positive social and environmental outcomes. Infrastructure agencies must be involved in this initial planning work to ensure these impacts are well understood.

The mapping of infrastructure, existing patterns of growth and areas that need careful management or protection will be required in regional plans. Regional plans affecting urban areas will therefore need to demonstrate how integrated planning principles can be achieved and identify areas for intensification of development. Regional areas will need to consider future growth against ongoing servicing costs to communities.

Regional plans will also set performance targets in the application of SPPs (as appropriate).

#### **SPP 2: Design Quality**

Regional plans should consider the intended urban form outcomes for different areas. This will require identifying areas where medium and high-rise development or low-scale infill is envisaged. They should identify the need for high quality open spaces, public realm, neighbourhoods, streets and activity centres where people have priority over vehicles. They should also identify where neighbourhood character will change, evolve or not change at all.

#### **SPP 3: Adaptive Reuse**

Regional plans should identify areas of regional character and significance that are dormant or are vacant.

#### **SPP 6: Housing Supply and Diversity**

Regional plans should identify appropriate land for housing development and redevelopment in areas that are accessible and well-connected to services, employment and infrastructure. Housing demand should be well-understood and informed by projected population growth and demographic trends.

Land supply in regional areas should take into account the projected workforce population, including housing that may be required for non-residents working in large-scale mining, agricultural, industrial or infrastructure projects.

Regional plans will set performance targets at the direction of SPPs (as appropriate).

#### **SPP 7: Cultural Heritage**

Regional plans should implement SPPs by recognising and supporting the appropriate conservation of areas and places of cultural heritage significance.

# **Theme: Infrastructure and Transport**

#### <u>SPP - 11 Strategic Transport Infrastructure</u>

Regional plans should identify the appropriate location and types of strategic transport facilities required as a basis for strategic infrastructure and land use planning. They should also identify appropriate locations for mixed use and higher density development close to activity centres and other strategic locations. Regional plans should have regard to considering and identifying future strategic transport infrastructure corridors and facilities requiring protection, setting aside land and accommodating changing technologies, growth and demand.

#### SPP 12 - Energy

Regional plans should implement SPPs and identify the appropriate location and types of infrastructure required for future energy requirements. Plans should also identify and protect future strategic infrastructure facilities and associated infrastructure requirements to support growth, new technologies and changing demands.

# ATTACHMENT C List of Previous Engagement for the Region

Details of engagement	Relevant planning region	Stakeholders engaged	Dates of engagement
Joint Planning Board Pilot Project  Between 2017 and 2019, six groups of councils participated in a pilot led by the Department to explore how Planning Agreements and Joint Planning Boards (JPBs) will work.  The pilot also produced Guidelines and a Template to assist JPBs to prepare a regional plan. These documents were designed so that each JPB has the flexibility to tailor the regional plan for their area according to local circumstances and planning issues.  No JPBs have however been established to date.	All except Far North and Kangaroo Island	Eyre Peninsula: Councils – Port Lincoln, Lower Eyre Peninsula, Tumby Bay, Cleve, Franklin Harbour, Kimba, Elliston, Streaky Bay, Wudinna, Ceduna.  Spencer Gulf Cities: Councils - Whyalla, Port Augusta and Port Pirie.	2017 to 2019
Local Government Regional Planning Committee (LGRPC)  The LGRPC supports delivery of regional plans by providing two-way communication between regional LGAs, their councils, communities and State Government.  The group meets with senior PLUS staff on a quarterly basis.	All	Two selected Chief Executive Officers (or proxies) from councils representatives from each Planning Region).	Q1, Q2 and Q3 2022
Agency Reference Group (ARG)  The ARG ensures the coordination of agency input into regional plans and provides advice on and represents the interests of respective agencies.	All	Senior staff representatives from the following stage agencies:  • Environment Protection Authority  • Department for Environment and Water	Since early 2022 and expected continue throughout program

Details of engagement	Relevant planning region	Stakeholders engaged	Dates of engagement
The group meets with senior PLUS staff on a bi-monthly basis and also has received briefings and presentations on regional plans from the chair of the Commission.		<ul> <li>Department for Infrastructure and Transport</li> <li>Office for Design and Architecture South Australia</li> <li>Department for Energy and Mining</li> <li>Department for the Premier and Cabinet</li> <li>Department of Primary Industries and Regions</li> <li>Infrastructure SA</li> <li>South Australian Country Fire Service</li> <li>South Australian Fire and Emergency Services Commission</li> <li>SA Housing Authority</li> <li>Department for Health and Wellbeing</li> <li>Department</li> <li>Renewal SA</li> <li>Department for Education</li> <li>South Australian Tourism Commission</li> </ul>	
State Agency data and information collaboration  PLUS staff worked closely with key state agencies regarding mapping and other data required to address certain requirements of the SPPs which relate to regional plans.	All	Representatives from all key state agencies which are relevant to regional plans.	Q2 and Q3 2022 (and expected continue throughout program)

Details of engagement	Relevant planning region	Stakeholders engaged	Dates of engagement
Monthly Policy Forum online meetings  These sessions operate on a monthly basis enabling PLUS staff to provide updates on Code Amendments, regional plans and other planning policy matters and allowing two-way feedback and discussion.  The forum has been used numerous occasions to provide briefings and two-way discussions on regional plans	All	Planning, building and other related staff from local government and the broader industry.	Throughout 2022 (and expected to continue throughout program)
Engagement on Climate Change Regional Plans Content  During 2021, a consultancy was engaged by PLUS to prepare climate change content for the regional plans. A report for each region was subsequently prepared with potential content (vision statements, policies and actions).  As part of the project, an initial workshop was held with key state agency representatives to identify key issues and topics for further workshops with local government.  Following that, four workshops were undertaken in central locations in regional SA (including online attendance) to cover the majority of the state's regions, being:  Limestone Coast Region (Naracoorte)  Murray Mallee Region (Mannum)  Eyre and Western Region (Port Lincoln) Mid-North & Yorke Peninsula Region (Clare).	All six country regions (noting in person and online attendance offered to representatives from the Far North and Kangaroo Island Regions)	State agency, council and relevant Landscape Board representatives.	May and June 2021

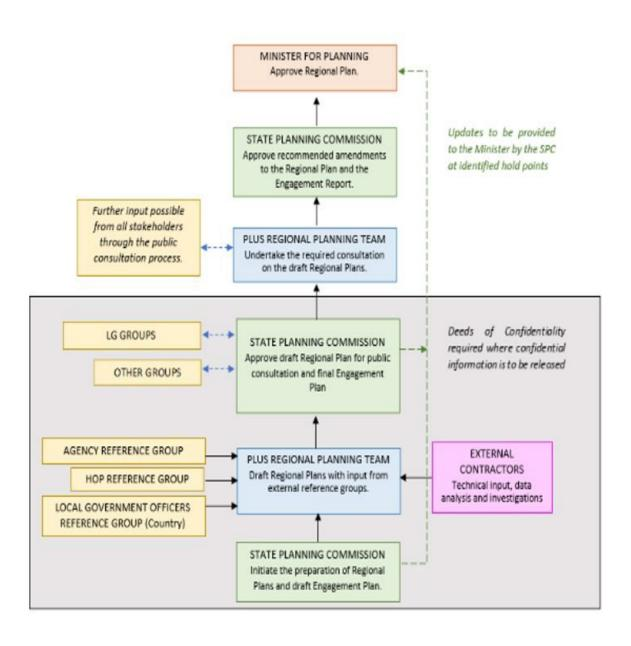
Details of engagement	Relevant planning region	Stakeholders engaged	Dates of engagement
Meetings of Regional Local Government Association groups  Ad hoc presentations and updates to these groups at their regular meetings.	All		Late 2021 and early 2022 (and expected to continue throughout the program)
Country Planning Officer Group (CPOG)  Ad hoc presentations and updates on regional plans at their regular meetings	All	Planning staff and other representatives from councils in the peri-urban and country areas of South Australia	Q2 and Q3 2022
Introductory meeting with the Outback Communities Authority (OCA)  An initial presentation and discussion around the Regional Plans Program. To develop working arrangements and understand key issues, types of communities and potential engagement approaches for the Far North Planning Region and outback generally.	Eyre and Western and Far North	Senior staff from the OCA	14 February 2022
Chief Executive Officer (CEO) forum  A forum hosted jointly by PLUS and the Local Government Association (LGA) to discuss regional planning amongst other things. Included presentations from various council CEOs and senior staff of local strategic planning that may feed into the Commission's regional plans.	All	Council CEOs and other senior local government staff.	27 May 2022

Details of engagement	Relevant planning region	Stakeholders engaged	Dates of engagement
Regional planning council introduction sessions Introductory presentations and question and answer sessions between PLUS staff and country council staff regarding the Commission's Principles and scope of regional plans, timeframe and potential content to deliver the Program.	All	Council CEOs and other senior Local Government staff	June 2022
Workshop with LGRPC regarding Engagement Approach for country regional plans  A workshop between a consultant engaged to develop the overarching Engagement Strategy for the regional plans Program, and members of the LGRPC to provide feedback and input.	All	Council CEO representatives from each Country Planning Region	10 May 2022
Regional Priorities Forums for the Upper Spencer Gulf  An all-day forum split into two halves with business and industry representatives (morning session) and community leaders (afternoon session).  The forum was hosted in a joint partnership between Spencer Gulf Cities (Regional LGA), PLUS and members from the State Planning Commission.  The forums were to identify key priorities to support current and future growth in the Upper Spencer Gulf area. There was a focus on priority areas including housing, transport and infrastructure, workforce and skills, and image and liveability.	Eyre and Western, Far North and Yorke and Mid North	<ul> <li>Business, industry and community leaders in the Upper Spencer Gulf area</li> <li>State agency, Local Government and other representatives.</li> </ul>	31 May 2022

Details of engagement	Relevant planning region	Stakeholders engaged	Dates of engagement
Consultation with country councils on previous strategic work and engagement	All	All country councils planning and related (e.g. engagement) staff.	July and August 2022
<ul> <li>PLUS forwarded templates to councils to complete seeking:</li> <li>information on current and recent strategic planning and related projects related engagement activities undertaken which are of potential relevance to the regional plan for the particular region</li> <li>contact details of local community groups and leaders whom may be directly consulted through engagement on the Program.</li> </ul>			
Regional Development Australia committees information request and briefings	All	Regional Development Australia committees Chief Executives and staff.	August 2022
PLUS sourced regional-scale strategic documents prepared by RDA groups from each region, andeld briefings with RDA CEs and staff, providing an overview of the regional plans.			

#### ATTACHMENT D

#### **Governance Arrangement for the preparation of regional plans**



### **ATTACHMENT E**

# Timetable for the Preparation of the Eyre and Western Region Plan by the State Planning Commission

Step	Responsibility	Timeframes			
Preparation					
<ul> <li>Drafting regional plan</li> <li>Engagement Plan prepared</li> <li>Constraints and opportunity and SPP mapping</li> <li>Preliminary engagement: workshops with key stakeholders</li> <li>Preliminary draft plan - council check-in.</li> </ul>	Department and Commission	20 Weeks			
Commission approval for consultation     Finalisation of draft regional plan     Minister to note	Department and Commission	12 weeks			
Preparation for engagement	Department	4 weeks			
Engagement					
Draft regional plan released for public consultation in accordance with the Community Engagement Charter and the prepared Community Engagement Plan.	Department	8 weeks (noting may be subject to change pending finalisation of Engagement Plan)			
Consideration of Engagement and Finalisation					
Submissions summarised.  Engagement Report prepared.	Department and Commission	8 weeks			
Amendments to the regional plan made.					
Commission endorse amendments and Engagement Report.	Commission	4 weeks			
Decision Process					
Minister considers the regional plan and the Engagement Report and makes decision.	Minister	4 weeks			
Implementation and Operation	Implementation and Operation				
Go- Live - Publish on the PlanSA portal.	Department	2-4 weeks			
Parliamentary Scrutiny					
Referral of approved regional plan to Environment, Resources and Development Committee.	Department	8 weeks			